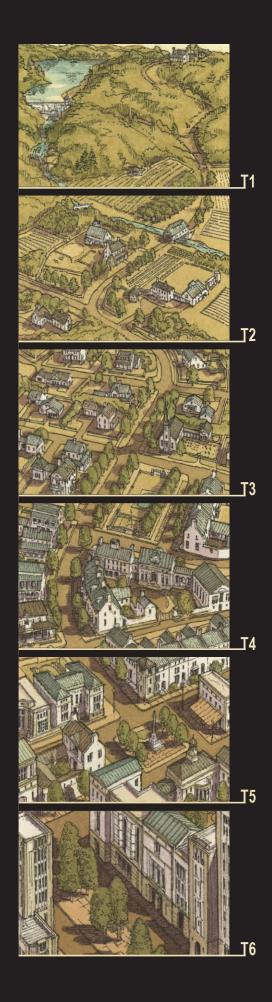
$\frac{S \; \mathsf{M} \; \mathsf{A} \; \mathsf{R} \; \mathsf{T} \; C \; \mathsf{O} \; \mathsf{D} \; \mathsf{E}}{\mathsf{V} \; \mathsf{E} \; \mathsf{R} \; \mathsf{S} \; \mathsf{I} \; \mathsf{O} \; \mathsf{N} \qquad \qquad 9 \; . \; 2}$



| ARTICI F | 1 GF | ENERAL TO ALL PLANS | ARTICI E | 5 RII | IILDING SCALE PLANS |
|------------|-------|----------------------------------|----------|-------|--|
| AITHOLL | | AUTHORITY | | | INSTRUCTIONS |
| | | APPLICABILITY | | | PRE-EXISTING CONDITIONS |
| | | INTENT | | | SPECIAL REQUIREMENTS |
| | | PROCESS | | | CIVIC ZONES |
| | | WARRANTS AND VARIANCES | | | SPECIFIC TO T1 NATURAL ZONE |
| | | SUCCESSION | | | BUILDING DISPOSITION |
| | 1.0 | OCCUCION | | | BUILDING CONFIGURATION |
| ARTICI F | 2. RF | EGIONAL SCALE PLANS | | | BUILDING FUNCTION |
| 7.11.11022 | | INSTRUCTIONS | | | PARKING AND DENSITY CALCULATIONS |
| | | SEQUENCE OF SECTOR DETERMINATION | | | PARKING LOCATION STANDARDS |
| | | | | | LANDSCAPE STANDARDS |
| | | (0-2) RESERVED OPEN SECTOR | | | SIGNAGE STANDARDS |
| | | (G-1) RESTRICTED GROWTH SECTOR | · | 0 | |
| | | (G-2) CONTROLLED GROWTH SECTOR | ARTICLE | 6. S1 | TANDARDS AND TABLES |
| | | (G-3) INTENDED GROWTH SECTOR | | | TRANSECT ZONE DESCRIPTIONS |
| | | (G-4) INFILL GROWTH SECTOR | | | SECTOR/COMMUNITY ALLOCATION |
| | | (SD) SPECIAL DISTRICTS | | | VEHICULAR LANE DIMENSIONS |
| | | | | | VEHICULAR LANE & PARKING ASSEMBLIES |
| ARTICLE | 3. NE | EW COMMUNITY SCALE PLANS | TABL | E 4A | PUBLIC FRONTAGES - GENERAL |
| | 3.1 | INSTRUCTIONS | TABL | E 4B | PUBLIC FRONTAGES - SPECIFIC |
| | 3.2 | SEQUENCE OF COMMUNITY DESIGN | TABL | E 4C | THOROUGHFARE ASSEMBLIES |
| | 3.3 | COMMUNITY UNIT TYPES | TABL | E 5 | PUBLIC LIGHTING |
| | 3.4 | TRANSECT ZONES | TABL | E 6 | PUBLIC PLANTING |
| | 3.5 | CIVIC ZONES | TABL | E 7 | PRIVATE FRONTAGES |
| | 3.6 | SPECIAL DISTRICTS | TABL | E 8 | BUILDING CONFIGURATION |
| | 3.7 | THOROUGHFARE STANDARDS | TABL | E 9 | BUILDING DISPOSITION |
| | 3.8 | DENSITY CALCULATIONS | TABL | E 10 | BUILDING FUNCTION & PARKING |
| | 3.9 | SPECIAL REQUIREMENTS | TABL | E 11 | PARKING CALCULATIONS |
| | | | TABL | E 12 | SPECIFIC FUNCTION & USE |
| ARTICLE | 4. IN | FILL COMMUNITY SCALE PLANS | TABL | E 13 | CIVIC SPACE |
| | 4.1 | INSTRUCTIONS | TABL | E 14 | SMARTCODE SUMMARY |
| | 4.2 | COMMUNITY UNIT TYPES | TABL | E 15 | A FORM-BASED CODE GRAPHICS - T3 |
| | 4.3 | TRANSECT ZONES | TABL | E 15 | B FORM-BASED CODE GRAPHICS - T4 |
| | 4.4 | CIVIC ZONES | TABL | E 15 | C FORM-BASED CODE GRAPHICS - T5 |
| | 4.5 | SPECIAL DISTRICTS | TABL | E 15 | D FORM-BASED CODE GRAPHICS - T6 |
| | 4.6 | PRE-EXISTING CONDITIONS | TABL | E 16 | SPECIAL DISTRICT STANDARDS |
| | 4.7 | SPECIAL REQUIREMENTS | TABL | E 17 | DEFINITIONS ILLUSTRATED |

ARTICLE 7. DEFINITIONS OF TERMS

SMART CODE VERSION 9.2

1.1 AUTHORITY

- 1.1.1 The action of the Municipality, State in the adoption of this Code is authorized under the Charter of the Municipality, Section X and Local and State Statutes, Section X.
- 1.1.2 This Code was adopted as one of the instruments of implementation of the public purposes and objectives of the adopted Municipal Comprehensive Plan. This Code is declared to be in accord with the Municipal Comprehensive Plan, as required by the Local Land Development Statutes.
- 1.1.3 This Code was adopted to promote the health, safety and general welfare of the ______ of _____, State and its citizens, including protection of the environment, conservation of land, energy and natural resources, reduction in vehicular traffic congestion, more efficient use of public funds, health benefits of a pedestrian environment, historic preservation, education and recreation, reduction in sprawl development, and improvement of the built environment.
- 1.1.4 This Code was adopted and may be amended by vote of the Planning Commission and Legislative Body.

1.2 APPLICABILITY

- 1.2.1 Provisions of this Code are activated by "shall" when required; "should" when recommended; and "may" when optional.
- 1.2.2 The provisions of this Code, when in conflict, shall take precedence over those of other codes, ordinances, regulations and standards except the Local Health and Safety Codes.
- 1.2.3 The existing _____ of _____, State Zoning Ordinances and the _____ of _____, State Subdivision Ordinances (the "Existing Local Codes") shall continue to be applicable to issues not covered by this Code except where the Existing Local Codes would be in conflict with Section 1.3 Intent.
- 1.2.4 Capitalized terms used throughout this Code may be defined in Article 7 Definitions of Terms. Article 7 contains regulatory language that is integral to this Code. Those terms not defined in Article 7 shall be accorded their commonly accepted meanings. In the event of conflicts between these definitions and those of the Existing Local Codes, those of this Code shall take precedence.
- 1.2.5 The metrics of Article 6 Standards and Tables are an integral part of this Code. However, the diagrams and illustrations that accompany them should be considered guidelines, with the exception of those on Table 15 Form-Based Code Graphics, which are also legally binding.
- 1.2.6 Where in conflict, numerical metrics shall take precedence over graphic metrics.

1.3 INTENT

The intent and purpose of this Code is to enable, encourage and qualify the implementation of the following policies:

1.3.1 THE REGION

- a. That the region should retain its natural infrastructure and visual character derived from topography, woodlands, farmlands, riparian corridors and coastlines.
- b. That growth strategies should encourage Infill and redevelopment in parity with New Communities.
- c. That development contiguous to urban areas should be structured in the pattern of Infill TND or Infill RCD and be integrated with the existing urban pattern.

- d. That development non-contiguous to urban areas should be organized in the pattern of CLD, TND, or RCD.
- e. That Affordable Housing should be distributed throughout the region to match job opportunities and to avoid concentrations of poverty.
- f. That transportation Corridors should be planned and reserved in coordination with land use.
- g. That green corridors should be used to define and connect the urbanized areas.
- h. That the region should include a framework of transit, pedestrian, and bicycle systems that provide alternatives to the automobile.

1.3.2 THE COMMUNITY

- a. That neighborhoods and Regional Centers should be compact, pedestrian-oriented and Mixed Use.
- b. That neighborhoods and Regional Centers should be the preferred pattern of development and that Districts specializing in a single use should be the exception.
- c. That ordinary activities of daily living should occur within walking distance of most dwellings, allowing independence to those who do not drive.
- d. That interconnected networks of Thoroughfares should be designed to disperse traffic and reduce the length of automobile trips.
- e. That within neighborhoods, a range of housing types and price levels should be provided to accommodate diverse ages and incomes.
- f. That appropriate building Densities and land uses should be provided within walking distance of transit stops.
- g. That Civic, institutional, and Commercial activity should be embedded in downtowns, not isolated in remote single-use complexes.
- h. That schools should be sized and located to enable children to walk or bicycle to them.
- i. That a range of Open Space including Parks, Squares, and playgrounds should be distributed within neighborhoods and downtowns.

1.3.3 THE BLOCK AND THE BUILDING

- a. That buildings and landscaping should contribute to the physical definition of Thoroughfares as Civic places.
- b. That development should adequately accommodate automobiles while respecting the pedestrian and the spatial form of public areas.
- That the design of streets and buildings should reinforce safe environments, but not at the expense of accessibility.
- d. That architecture and landscape design should grow from local climate, topography, history, and building practice.
- That buildings should provide their inhabitants with a clear sense of geography and climate through energy efficient methods.
- f. That Civic Buildings and public gathering places should be provided as locations that reinforce community identity and support self-government.
- g. That Civic Buildings should be distinctive and appropriate to a role more important than the other buildings that constitute the fabric of the city.
- h. That the preservation and renewal of historic buildings should be facilitated, to affirm the continuity and evolution of society.
- i. That the harmonious and orderly evolution of urban areas should be secured through form-based codes.

SC6

1.3.4 THE TRANSECT

- a. That Communities should provide meaningful choices in living arrangements as manifested by distinct physical environments.
- b. That the Transect Zone descriptions on Table 1 shall constitute the Intent of this Code with regard to the general character of each of these environments.

1.4 PROCESS

- 1.4.1 Municipality hereby creates a Consolidated Review Committee ("CRC") comprised of a member from each regulatory agency having jurisdiction over the permitting of a project, a representative of the Development and Design Center, and the town architect, to process administratively applications and plans for proposed projects.
- 1.4.2 The geographic locations of the Sectors and the standards for the Transect Zones shall be determined as set forth in Article 2, Article 3, Article 4, and Article 5 through a process of public consultation with approval by the Legislative Body. Once these determinations have been incorporated into this Code and its associated plans, then projects that require no Variances or Warrants, or only Warrants, shall be processed administratively without further recourse to public consultation.
- 1.4.3 An owner may appeal a decision of the CRC to the Board of Zoning Adjustment and may appeal a decision of the Board of Zoning Adjustment to the Legislative Body.
- 1.4.4 Should a violation of an approved Regulating Plan occur during construction, or should any construction, site work, or development be commenced without an approved Regulating Plan or Building Scale Plan, the Board of Zoning Adjustment has the right to require the owner to stop, remove, and/or mitigate the violation, or to secure a Variance to cover the violation.

1.5 WARRANTS AND VARIANCES

- 1.5.1 There shall be two types of deviation from the requirements of this Code: Warrants and Variances. Whether a deviation requires a Warrant or Variance shall be determined by the CRC.
- 1.5.2 A Warrant is a ruling that would permit a practice that is not consistent with a specific provision of this Code but is justified by the provisions of Section 1.3 Intent. The CRC shall have the authority to approve or disapprove administratively a request for a Warrant pursuant to regulations established by the CRC.
- 1.5.3 A Variance is any ruling on a deviation other than a Warrant. Variances shall be granted only in accordance with _______, as amended.
- 1.5.4 The request for a Warrant or Variance shall not subject the entire application to public hearing, but only that portion necessary to rule on the specific issue requiring the relief.
- 1.5.5 The following standards and requirements shall not be available for Warrants or Variances:
 - a. The maximum dimensions of traffic lanes. (See Table 3a.)
 - b. The required provision of Rear Alleys and Rear Lanes.
 - c. The minimum Base Residential Densities. (See Table 14b.)
 - d. The permission to build Accessory Buildings.
 - e. The minimum requirements for parking. (See Table 10.)

1.6 SUCCESSION

1.6.1 Twenty years after the approval of a Regulating Plan, each Transect Zone, except the T1 Natural and T2 Rural Zones, shall be automatically rezoned to the successional (next higher) Transect Zone, unless denied in public hearing by the Legislative Body.

ARTICLE 1. SMARTCODE MODULES

- 1.7 FOR INCENTIVES
- 1.8 FOR AFFORDABLE HOUSING INCENTIVES
- 1.9 FOR HAZARD MITIGATION STANDARDS
- 1.10 FOR HAZARD MITIGATION STANDARDS

SC8
SMARTCODE VERSION 9.2

2.1 INSTRUCTIONS

- 2.1.1 This Article governs the preparation of Regional Scale Plans ("Regional Plans") that allocate Sectors. For lands within Municipality that have been mapped pursuant to this Article, Sections 2.5 et seq. prescribe the Community Unit types permitted in each Growth Sector. Articles 3 and 4 regulate the standards of those Community Unit types.
- 2.1.2 Regional Plans shall integrate the largest practical geographic area, overlapping property lines as necessary and municipal boundaries if possible.
- 2.1.3 Regional Sectors are defined in Article 2 and are comprised of Open Space and growth areas. Growth areas are intended for the development of Communy Units, defined in Article 3 and Article 4, which in turn are comprised of Transect Zones, defined by the elements appropriate to them in Article 5 and Article 6.
- 2.1.4 Regional Plans shall be prepared by the Planning Office and/or consultants under its supervision. The process shall involve citizen participation and the approval of the Legislative Body.

2.2 SEQUENCE OF SECTOR DETERMINATION

Determination of Sector designations shall be made in the following sequence:

- 2.2.1 The areas to be designated Preserved Open Sector (O-1) shall be mapped using the criteria listed in Section 2.3. The outline of this Sector is effectively the Rural Boundary Line, which is permanent.
- 2.2.2 The areas to be designated Reserved Open Sector (O-2) shall be mapped using the criteria listed under Section 2.4. The outline of this Sector is effectively the Urban Boundary Line which is to be adjusted by the ongoing permitting of New Community Plans or Infill Community Plans in accordance with this Code.
- 2.2.3 The areas to be designated Infill Growth Sectors (G-4) shall be mapped as described in Section 2.8. These areas may be redeveloped according to Article 4 of this Code.
- 2.2.4 All remaining areas shall be available for new development pursuant to New Community Plans submitted and approved in accordance with Article 3 of this Code. These areas shall be assigned to the Restricted Growth Sector, the Controlled Growth Sector, or the Intended Growth Sector using the criteria listed in this Article. Within these Sectors, the Community Unit types of CLD (Clustered Land Development), TND (Traditional Neighborhood Development), and RCD (Regional Center Development), shall be permitted to the extent set forth in Table 2.
- 2.2.5 Within the four Growth Sectors, development according to the Existing Local Codes remains as an option.
- 2.2.6 Those areas that cannot or should not conform to one of the Community Unit types shall be allocated to Special Districts. See Section 2.9.
- 2.2.7 A system for the gradual Transfer of Development Rights (TDR) shall be established and administered for the purpose of transferring development rights from the Reserved Open Sector (O-2) to the Growth Sectors as set forth in Section 2.4.3.

2.3 (O-1) PRESERVED OPEN SECTOR

2.3.1 The Preserved Open Sector shall consist of Open Space that is protected from development in perpetuity. The Preserved Open Sector includes areas under environmental protection by law or regulation, as well as land acquired for conservation through purchase, by easement, or by past Transfer of Development Rights.

- 2.3.2 The Preserved Open Sector shall consist of the aggregate of the following categories:
 - a. surface waterbodies
 - b. protected wetlands
 - c. protected habitat
 - d. riparian Corridors
 - e. purchased Open Space
 - f. conservation easements
 - g. transportation Corridors
 - h. areas residual to Clustered Land Development (CLD)
- 2.3.3 Development and construction within the Preserved Open Sector and the specifications required to do so shall be determined on an individual project basis by public hearing of the Legislative Body.

2.4 (O-2) RESERVED OPEN SECTOR

- 2.4.1 The Reserved Open Sector shall consist of Open Space that should be, but is not yet, protected from development.
- 2.4.2 The Reserved Open Sector shall consist of the aggregate of the following categories:
 - a. flood plain, including Special Flood Hazard Areas
 - b. steep slopes
 - c. Open Space to be acquired
 - d. Corridors to be acquired
 - e. buffers to be acquired
 - f. legacy woodland
 - g. legacy farmland
 - h. legacy viewsheds
- 2.4.3 The Reserved Open Sector is a Transfer of Development Rights (TDR) sending area, for the gradual sale of rights for development in the Controlled Growth Sector and the Intended Growth Sector. An owner who has purchased such development rights may exceed the allocated Densities of New Communities as set forth in Section 3.8 and Table 14b. Areas from where development rights have been transferred shall be designated Preserved Open Sector. The Planning Office shall maintain a record of such transfers, updating the regional map accordingly.
- 2.4.4 (For HAZARD MITIGATION STANDARDS)

2.5 (G-1) RESTRICTED GROWTH SECTOR

- 2.5.1 The Restricted Growth Sector shall be assigned to areas that have value as Open Space but nevertheless are subject to development, either because the zoning has already been granted or because there is no legally defensible reason, in the long term, to deny it.
- 2.5.2 Within the Restricted Growth Sector, Clustered Land Development (CLD) shall be permitted By Right.

2.6 (G-2) CONTROLLED GROWTH SECTOR

- 2.6.1 The Controlled Growth Sector shall be assigned to those locations that can support Mixed Use by virtue of proximity to an existing or planned Thoroughfare.
- 2.6.2 Within the Controlled Growth Sector, CLD and Traditional Neighborhood Development (TND) shall be permitted By Right.
- 2.6.3 Any TND on an existing or projected rail or Bus Rapid Transit (BRT) network may

SC10
SMARTCODE VERSION 9.2

be redesignated in whole or in part as TOD and permitted the higher Density represented by the Effective Parking allowance in Section 5.9.2d. The use of a TOD overlay requires approval by Variance.

2.7 (G-3) INTENDED GROWTH SECTOR

- 2.7.1 The Intended Growth Sector shall be assigned to those locations that can support substantial Mixed Use by virtue of proximity to an existing or planned regional Thoroughfare and/or transit.
- 2.7.2 Within the Intended Growth Sector, Communities in the pattern of Regional Center Developments (RCD), as well as TNDs, shall be permitted By Right, .
- 2.7.3 Any TND or RCD on an existing or projected rail or Bus Rapid Transit (BRT) network may be redesignated in whole or in part as TOD and permitted the higher Density represented by the Effective Parking allowance in Section 5.9.2d. The use of a TOD overlay requires approval by Variance.

2.8 (G-4) INFILL GROWTH SECTOR

2.8.1 The Infill Growth Sector shall be assigned to areas already developed, having the potential to be modified, confirmed or completed in the pattern of Infill TNDs or Infill RCDs.

2.9 (SD) SPECIAL DISTRICTS

- 2.9.1 Special District designations shall be assigned to areas that, by their intrinsic size, Function, or Configuration, cannot conform to the requirements of a CLD, a TND, or an RCD as set forth in Article 3.
- 2.9.2 Conditions of development for Special Districts shall be determined in public hearing of the Legislative Body and recorded on Table 16. Alternatively, the provisions of the Existing Local Codes shall remain applicable to Special Districts.

ARTICLE 2. SMARTCODE MODULES

2.4 FOR HAZARD MITIGATION STANDARDS

3.1 INSTRUCTIONS

- 3.1.1 Within the Growth Sectors as shown on the Regional Scale Plan ("Regional Plan"), the provisions of Article 3 and this Code in general shall be available By Right, upon request by the owner.
- 3.1.2 New Community Plans may be prepared in the absence of a Regional Plan or Comprehensive Plan by approval of the Legislative Body. New Community Plans may contain more than one Community Unit and/or more than one Community Unit type.
- 3.1.3 Once the CRC or Legislative Body approves a New Community Plan, the parcel shall become a Community Planning Area and shall be marked as such on the Zoning Map of Municipality. Within the Community Planning Area, this Code shall be the exclusive and mandatory zoning regulation, and its provisions shall be applied in their entirety.
- 3.1.4 New Community Plans submitted in accordance with the provisions of this Code, for the appropriate Sector of a Regional Plan and requiring no Variances, shall be approved administratively by the CRC.
- 3.1.5 New Community Plans may be prepared by an owner or by the Planning Office.
- 3.1.6 New Community Plans shall include a Regulating Plan consisting of one or more maps showing the following for each Community Unit in the plan area, in compliance with the standards described in this Article:
 - a. Transect Zones
 - b. Civic Zones
 - c. Thoroughfare network
 - d. Special Districts, if any
 - e. Special Requirements, if any
 - f. numbers of Warrants or Variances, if any.
- 3.1.7 New Community Plans shall include one set of preliminary site plans for each Transect Zone, as provided by Table 15 and Section 5.1.3a.

3.2 SEQUENCE OF COMMUNITY DESIGN

- 3.2.1 The site shall be structured using one or several Pedestrian Sheds, which should be located according to existing conditions, such as traffic intersections, adjacent developments, and natural features. The site or any Community Unit within it may be smaller or larger than its Pedestrian Shed.
- 3.2.2 The Pedestrian Sheds may be adjusted to include land falling between or outside them, but the extent of each shall not exceed the acreage limit specified in Section 3.3 for the applicable Community Unit type. An Adjusted Pedestrian Shed becomes the boundary of a Community Unit.
- 3.2.3 Areas of Transect Zones (Section 3.4) shall be allocated within the boundaries of each Community Unit as appropriate to its type. See Section 3.3 and Table 14a.
- 3.2.4 Civic Zones shall be assigned according to Section 3.5.
- 3.2.5 Special Districts, if any, shall be assigned according to Section 3.6.
- 3.2.6 The Thoroughfare network shall be laid out according to Section 3.7.
- 3.2.7 Density shall be calculated according to Section 3.8.
- 3.2.8 Remnants of the site outside the Adjusted Pedestrian Shed(s) shall be assigned to Transect Zones or Civic Space by Warrant or Special District by Variance.

SC12

SMARTCODE VERSION 9.2

3.3 COMMUNITY UNIT TYPES

3.3.1 Clustered Land Development (CLD)

- a. A Clustered Land Development (CLD) shall be permitted within the G-1 Restricted Growth Sector and the G-2 Controlled Growth Sector.
- b. A CLD shall be structured by one Standard Pedestrian Shed and shall consist of no fewer than 30 acres and no more than 80 acres.
- c. A CLD shall include Transect Zones as allocated on Table 2 and Table 14a. A minimum of 50% of the Community Unit shall be permanently allocated to a T1 Natural Zone and/or T2 Rural Zone.

3.3.2 Traditional Neighborhood Development (TND)

- a. A Traditional Neighborhood Development (TND) shall be permitted within the G-2 Controlled Growth Sector, the G-3 Intended Growth Sector, and the G-4 Infill Growth Sector.
- b. A TND within the G-2 Controlled Growth Sector and the G-3 Intended Growth Sector shall be structured by one Standard or Linear Pedestrian Shed and shall be no fewer than 80 acres and no more than 160 acres. See Article 4 for Infill TND acreage requirements in the G-4 Infill Growth Sector.
- c. A TND shall include Transect Zones as allocated on Table 2 and Table 14a.
- d. Larger sites shall be designed and developed as multiple Communities, each subject to the individual Transect Zone requirements for its type as allocated on Table 2 and Table 14a. The simultaneous planning of adjacent parcels is encouraged.
- e. In the T-4 General Urban Zone, a minimum Residential mix of three Building Disposition types (none less than 20%) shall be required, selected from Table 9.

3.3.3 REGIONAL CENTER DEVELOPMENT (RCD)

- a. A Regional Center Development (RCD) shall be permitted within the G-3 Intended Growth Sector and the G-4 Infill Growth Sector.
- b. An RCD within the G-3 Intended Growth Sector shall be structured by one Long Pedestrian Shed or Linear Pedestrian Shed and shall consist of no fewer than 80 acres and no more than 640 acres. See Article 4 for Infill RCD acreage requirements in the G-4 Infill Growth Sector
- c. An RCD shall include Transect Zones as allocated on Table 2 and Table 14a.
- d. For larger sites, an RCD may be adjoined without buffer by one or more TNDs, each subject to the individual Transect Zone requirements for TND as allocated on Table 2 and Table 14a. The simultaneous planning of adjacent parcels is encouraged.

3.3.4 TRANSIT ORIENTED DEVELOPMENT (TOD)

- a. Any TND or RCD on an existing or projected rail or Bus Rapid Transit (BRT) network may be redesignated in whole or in part as TOD and permitted the higher Density represented by the Effective Parking allowance in Section 5.9.2d.
- b. The use of a TOD overlay requires approval by Variance.

3.4 TRANSECT ZONES

- 3.4.1 Transect Zones shall be assigned and mapped on each New Community Plan according to the percentages allocated on Tables 2 and 14a.
- 3.4.2 A Transect Zone may include any of the elements indicated for its T-zone number throughout this Code, in accordance with Intent described in Table 1 and the metric standards summarized in Table 14.

3.5 CIVIC ZONES

3.5.1 **G**ENERAL

- a. Civic Zones dedicated for public use shall be required for each Community Unit and designated on the New Community Plan as Civic Space (CS) and Civic Building (CB).
- b. Civic Space Zones are public sites permanently dedicated to Open Space.
- c. Civic Building Zones are sites dedicated for buildings generally operated by not-for-profit organizations dedicated to culture, education, religion, government, transit and municipal parking, or for a use approved by the Legislative Body.
- d. A Civic Zone may be permitted by Warrant if it does not occupy more than 20% of a Pedestrian Shed, otherwise it is subject to the creation of a Special District. See Section 3.6.
- e. Parking for Civic Zones shall be determined by Warrant. Civic parking lots may remain unpaved if graded, compacted and landscaped.

3.5.2 Civic Zones Specific to T1 & T2 Zones

 a. Civic Buildings and Civic Spaces within T1 Natural and T2 Rural Zones shall be permitted only by Variance.

3.5.3 CIVIC SPACE (CS) SPECIFIC TO T3-T6 ZONES

- a. Each Pedestrian Shed shall assign at least 5% of its Urbanized area to Civic Space.
- b. Civic Spaces shall be designed as generally described in Table 13, approved by Warrant, and distributed throughout Transect Zones as described in Table 14e.
- c. Those portions of the T1 Natural Zone that occur within a development parcel shall be part of the Civic Space allocation and should conform to the Civic Space types specified in Table 13a or 13b.
- d. Each Pedestrian Shed shall contain at least one Main Civic Space. The Main Civic Space shall be within 800 feet of the geographic center of each Pedestrian Shed, unless topographic conditions, pre-existing Thoroughfare alignments or other circumstances prevent such location. A Main Civic Space shall conform to one of the types specified in Table 13b, 13c, or 13d.
- e. Within 800 feet of every Lot in Residential use, a Civic Space designed and equipped as a playground shall be provided. A playground shall conform to Table 13e.
- f. Each Civic Space shall have a minimum of 50% of its perimeter enfronting a Thoroughfare, except for playgrounds.
- g. Civic Spaces may be permitted within Special Districts by Warrant.
- h. Parks may be permitted in Transect Zones T4, T5 and T6 by Warrant.

3.5.4 CIVIC BUILDINGS (CB) SPECIFIC TO T3-T6 ZONES

- a. The owner shall covenant to construct a Meeting Hall or a Third Place in proximity to the Main Civic Space of each Pedestrian Shed. Its corresponding Public Frontage shall be equipped with a shelter and bench for a transit stop.
- b. One Civic Building Lot shall be reserved for an elementary school. Its area shall be one (1) acre for each increment of 100 dwelling units provided by the Community Plan, with a minimum of three (3) acres. The school site may be within any Transect Zone. Any playing fields should be outside the Pedestrian Shed.
- c. One Civic Building Lot suitable for a childcare building shall be reserved within each Pedestrian Shed. The owner or a homeowners' association or other community council may organize, fund and construct an appropriate building as the need arises.

SC14

SMART CODE VERSION 9.2

- d. Civic Building sites shall not occupy more than 20% of the area of each Pedestrian Shed.
- e. Civic Building sites should be located within or adjacent to a Civic Space, or at the axial termination of a significant Thoroughfare.
- f. Civic Buildings shall not be subject to the standards of Article 5. The particulars of their design shall be determined by Warrant.
- g. Civic Buildings may be permitted within Special Districts by Warrant.

3.6 SPECIAL DISTRICTS

3.6.1 Special District designations shall be assigned to areas that, by their intrinsic size, Function, or Configuration, cannot conform to the requirements of any Transect Zone or combination of zones. Conditions of development for Special Districts shall be determined in public hearing of the Legislative Body and recorded on Table 16.

3.7 THOROUGHFARE STANDARDS

3.7.1 **G**ENERAL

- a. Thoroughfares are intended for use by vehicular and pedestrian traffic and to provide access to Lots and Open Spaces.
- b. Thoroughfares shall generally consist of vehicular lanes and Public Frontages.
- c. Thoroughfares shall be designed in context with the urban form and desired design speed of the Transect Zones through which they pass. The Public Frontages of Thoroughfares that pass from one Transect Zone to another shall be adjusted accordingly or, alternatively, the Transect Zone may follow the alignment of the Thoroughfare to the depth of one Lot, retaining a single Public Frontage throughout its trajectory.
- d. Within the most rural Zones (T1 and T2) pedestrian comfort shall be a secondary consideration of the Thoroughfare. Design conflict between vehicular and pedestrian generally shall be decided in favor of the vehicle. Within the more urban Transect Zones (T3 through T6) pedestrian comfort shall be a primary consideration of the Thoroughfare. Design conflict between vehicular and pedestrian movement generally shall be decided in favor of the pedestrian.
- e. The Thoroughfare network shall be designed to define Blocks not exceeding the size prescribed in Table 14c. The perimeter shall be measured as the sum of Lot Frontage Lines. Block perimeter at the edge of the development parcel shall be subject to approval by Warrant.
- f. All Thoroughfares shall terminate at other Thoroughfares, forming a network. Internal Thoroughfares shall connect wherever possible to those on adjacent sites. Cul-de-sacs shall be subject to approval by Warrant to accommodate specific site conditions only.
- g. Each Lot shall Enfront a vehicular Thoroughfare, except that 20% of the Lots within each Transect Zone may Enfront a Passage.
- h. Thoroughfares along a designated B-Grid may be exempted by Warrant from one or more of the specified Public Frontage or Private Frontage requirements. See Table 7.
- i. Standards for Paths and Bicycle Trails shall be approved by Warrant.
- j. The standards for Thoroughfares within Special Districts shall be determined by Variance.

3.7.2 VEHICULAR LANES

- a. Thoroughfares may include vehicular lanes in a variety of widths for parked and for moving vehicles, including bicycles. The standards for vehicular lanes shall be as shown in Table 3A.
- b. A bicycle network consisting of Bicycle Trails, Bicycle Routes and Bicycle Lanes should be provided throughout as defined in Article 7 Definitions of Terms and allocated as specified in Table 14d. Bicycle Routes should be marked with Sharrows. The community bicycle network shall be connected to existing or proposed regional networks wherever possible.

3.7.3 Public Frontages

a. General to all zones T1, T2, T3, T4, T5, T6

- i. The Public Frontage contributes to the character of the Transect Zone, and includes the types of Sidewalk, Curb, planter, bicycle facility, and street trees.
- ii. Public Frontages shall be designed as shown in Table 4A and Table 4B and allocated within Transect Zones as specified in Table 14d.
- iii. Within the Public Frontages, the prescribed types of Public Planting and Public Lighting shall be as shown in Table 4A, Table 4B, Table 5 and Table 6. The spacing may be adjusted by Warrant to accommodate specific site conditions.

b. Specific to zones T1, T2, T3

- i. The Public Frontage shall include trees of various species, naturalistically clustered, as well as understory.
- The introduced landscape shall consist primarily of native species requiring minimal irrigation, fertilization and maintenance. Lawn shall be permitted only by Warrant.

c. Specific to zone T4, T5, T6

i. The introduced landscape shall consist primarily of durable species tolerant of soil compaction.

d. Specific to zone T4

i. The Public Frontage shall include trees planted in a regularly-spaced Allee pattern of single or alternated species with shade canopies of a height that, at maturity, clears at least one Story.

e. Specific to zones T5, T6

- i. The Public Frontage shall include trees planted in a regularly-spaced Allee pattern of single species with shade canopies of a height that, at maturity, clears at least one Story. At Retail Frontages, the spacing of the trees may be irregular, to avoid visually obscuring the shopfronts.
- ii. Streets with a Right-of-Way width of 40 feet or less shall be exempt from the tree requirement.

3.8 DENSITY CALCULATIONS

- 3.8.1 All areas of the New Community Plan site that are not part of the O-1 Preserved Sector shall be considered cumulatively the Net Site Area. The Net Site Area shall be allocated to the various Transect Zones according to the parameters specified in Table 14a.
- 3.8.2 Density shall be expressed in terms of housing units per acre as specified for the area of each Transect Zone by Table 14b. For purposes of Density calculation, the Transect Zones include the Thoroughfares but not land assigned to Civic Zones. Ten percent (10%) shall be in the Affordable Housing range.

SC16

SMARTCODE VERSION 9.2

- 3.8.3 The Base Density of the Community Unit may be increased by the Transfer of Development Rights (TDR) up to the amount specified for each Zone by Table 14b. Fifteen percent (15%) of the increase in housing units by TDR shall be in the Affordable Housing range.
- 3.8.4 Within the percentage range shown on Table 14b for Other Functions, the housing units specified on Table 14b shall be exchanged at the following rates:
 - a. For Lodging: 2 bedrooms for each unit of Net Site Area Density.
 - b. For Office or Retail: 1000 square feet for each unit of Net Site Area Density.
 - c. The number of units exchanged shall be subject to approval by Warrant.
- 3.8.5 The housing and other Functions for each Transect Zone shall be subject to further adjustment at the building scale as limited by Table 10, Table 11 and Section 5.9.

3.9 SPECIAL REQUIREMENTS

- 3.9.1 A New Community Plan may designate any of the following Special Requirements:
 - a. A differentiation of the Thoroughfares as A-Grid and B-Grid. Buildings along the A-Grid shall be held to the highest standard of this Code in support of pedestrian activity. Buildings along the B-Grid may be more readily considered for Warrants allowing automobile-oriented standards. The Frontages assigned to the B-Grid shall not exceed 30% of the total length of Frontages within a Pedestrian Shed.
 - b. Designations for Mandatory and/or Recommended Retail Frontage requiring or advising that a building provide a Shopfront at Sidewalk level along the entire length of its Private Frontage. The Shopfront shall be no less than 70% glazed in clear glass and shaded by an awning overlapping the Sidewalk as generally illustrated in Table 7 and specified in Article 5. The first floor shall be confined to Retail use through the depth of the second Layer. (Table 17d)
 - c. Designations for Mandatory and/or Recommended Gallery Frontage, requiring or advising that a building provide a permanent cover over the Sidewalk, either cantilevered or supported by columns. The Gallery Frontage designation may be combined with a Retail Frontage designation..
 - d. Designations for Mandatory and/or Recommended Arcade Frontage, requiring or advising that a building overlap the Sidewalk such that the first floor Facade is a colonnade. The Arcade Frontage designation may be combined with a Retail Frontage designation.
 - e. A designation for Coordinated Frontage, requiring that the Public Frontage (Table 4A) and Private Frontage (Table 7) be coordinated as a single, coherent landscape and paving design.
 - f. Designations for Mandatory and/or Recommended Terminated Vista locations, requiring or advising that the building be provided with architectural articulation of a type and character that responds visually to the location, as approved by the CRC.
 - g. A designation for Cross Block Passages, requiring that a minimum 8-foot-wide pedestrian access be reserved between buildings.
 - h. A designation for Buildings of Value, requiring that such buildings and structures may be altered or demolished only in accordance with Municipal Preservation Standards and Protocols.

ARTICLE 3. SMARTCODE MODULES

3.5.2 b. FOR HAZARD MITIGATION STANDARDS

3.7 FOR ENVIRONMENTAL STANDARDS

3.7.3 a. FOR NATURAL DRAINAGE STANDARDS

3.7.3 c. FOR NATURAL DRAINAGE STANDARDS

SC18
SMARTCODE VERSION 9.2

4. 1 INSTRUCTIONS

- 4.1.1 Within the G-4 Infill Growth Sector of the Regional Plan (Article 2), or other areas designated as Infill, the Planning Office shall prepare, or have prepared on its behalf, Infill Regulating Plans to guide further development. Infill Regulating Plans shall be prepared in a process of public consultation subject to approval by the Legislative Body.
- 4.1.2 Infill Regulating Plans shall regulate, at minimum, an area the size of the Pedestrian Shed commensurate with its Community Unit type as listed in Section 4.2. The Planning Office shall determine a Community Unit type based on existing conditions and intended evolution in the plan area.
- 4.1.3 Infill Regulating Plans shall consist of one or more maps showing the following:
 - a. The outline(s) of the Pedestrian Shed(s) and the boundaries of the Community Unit(s)
 - b. Transect Zones and any Civic Zones within each Pedestrian Shed, assigned according to an analysis of existing conditions and future needs
 - c. a Thoroughfare network, existing or planned (Table 3A, Table 3B, Table 4A, Table 4B, and Table 4C)
 - d. any Special Districts (Section 4.5)
 - e. any Special Requirements (Section 4.7)
 - f. a record of any Warrants or Variances.
- 4.1.4 Within any area subject to an approved Infill Regulating Plan, this Code becomes the exclusive and mandatory regulation. Property owners within the plan area may submit Building Scale Plans under Article 5 in accordance with the provisions of this Code. Building Scale Plans requiring no Variances shall be approved administratively by the CRC.
- 4.1.5 The owner of a parcel, or abutting parcels, consisting of 10 acres or more of contiguous lots within an area subject to an Infill Regulating Plan may apply to prepare a Special Area Plan. In consultation with the Planning Office, a Special Area Plan may assign new Transect Zones, Civic Zones, Thoroughfares, Special Districts and/or Special Requirements as provided in this Code, with appropriate transitions to abutting areas. Special Area Plans may be approved by Warrant.
- 4.1.6 The owner of a parcel, or abutting parcels, consisting of 30 acres or more of contiguous lots, whether inside or outside an area already subject to an Infill Regulating Plan, may initiate the preparation of a New Community Plan. New Community Plans for the G-4 Sector, or other areas designated as Infill by the Planning Office, shall regulate, at minimum, an area the size of the Pedestrian Shed commensurate with its Community Unit type as listed in Section 4.2, even if it overlaps adjacent parcels. Both the site and plan area should connect and blend with surrounding urbanism.

4.2 COMMUNITY UNIT TYPES

- 4.2.1 Infill Regulating Plans shall encompass one or more of the following Community Unit types. The allocation percentages of Table 14a do not apply.
- 4.2.2 INFILL TND (TRADITIONAL NEIGHBORHOOD DEVELOPMENT)

a. An Infill TND should be assigned to neighborhood areas that are predominantly residential with one or more Mixed Use Corridors or centers. An Infill TND shall be mapped as at least one complete Standard Pedestrian Shed, which may be adjusted as a Network Pedestrian Shed, oriented around one or more existing or planned Common Destinations.

 The edges of an Infill TND should blend into adjacent neighborhoods and/or a downtown without buffers.

4.2.3 Infill RCD (REGIONAL CENTER DEVELOPMENT)

- a. An Infill RCD should be assigned to downtown areas that include significant Office and Retail uses as well as government and other Civic institutions of regional importance. An Infill RCD shall be mapped as at least one complete Long or Linear Pedestrian Shed, which may be adjusted as a Network Pedestrian Shed, oriented around an important Mixed Use Corridor or center.
- b. The edges of an Infill RCD should blend into adjacent neighborhoods without buffers.

4.2.4 INFILL TOD (TRANSIT ORIENTED DEVELOPMENT)

- a. Any Infill TND or Infill RCD on an existing or projected rail or Bus Rapid Transit (BRT) network may be redesignated in whole or in part as TOD and permitted the higher Density represented by the Effective Parking allowance in Section 5.9.2d.
- b. The use of a TOD overlay shall be approved by Variance.

4.3 TRANSECT ZONES

- 4.3.1 Transect Zone standards for Infill Regulating Plans should be calibrated by means of a survey of exemplary existing and intended conditions, as identified in a process of public consultation and subject to the approval of the Legislative Body. Metrics shall be recorded on Table 14 and Table 15.
- 4.3.2 A Transect Zone shall include elements indicated by Article 3, Article 5, and Article 6.

4.4 CIVIC ZONES

4.4.1 GENERAL

- a. Infill Plans should designate Civic Space Zones (CS) and Civic Building Zones (CB).
- b. A Civic Zone may be permitted by Warrant if it does not occupy more than 20% of a Pedestrian Shed, otherwise it is subject to the creation of a Special District. See Section 4.5.
- c. Parking provisions for Civic Zones shall be determined by Warrant.

4.4.2 CIVIC SPACE ZONES (CS)

a. Civic Spaces shall be generally designed as described in Table 13, their type determined by the surrounding or adjacent Transect Zone in a process of public consultation subject to the approval of the Legislative Body.

4.4.3 CIVIC BUILDING ZONES (CB)

- a. Civic Buildings shall be permitted by Variance in any Transect Zone or by Warrant on Civic Zones reserved in the Infill Regulating Plan.
- b. Civic Buildings shall not be subject to the Requirements of Article 5. The particulars of their design shall be determined by Warrant.

4.5 SPECIAL DISTRICTS

4.5.1 Areas that, by their intrinsic size, Function, or Configuration, cannot conform to the requirements of any Transect Zone or combination of zones shall be designated as Special Districts by the Planning Office in the process of preparing an Infill Plan. Conditions of development for Special Districts shall be determined in public hearing of the Legislative Body and recorded on Table 16.

SC20

4.6 PRE-EXISTING CONDITIONS

- 4.6.1 Existing buildings and appurtenances that do not conform to the provisions of this Code may continue in the same use and form until a Substantial Modification occurs or is requested, at which time the Consolidated Review Committee (CRC) shall determine the provisions of this Section that shall apply.
- 4.6.2 Existing buildings that have at any time received a certificate of occupancy shall not require upgrade to the current Building Code and when renovated may meet the standards of the code under which they were originally permitted.
- 4.6.3 The modification of existing buildings is permitted By Right if such changes result in greater conformance with the specifications of this Code.
- 4.6.4 Where buildings exist on adjacent Lots, the CRC may require that a proposed building match one or the other of the adjacent Setbacks and heights rather than the provisions of this Code.
- 4.6.5 Any addition to or modification of a Building of Value that has been designated as such by the Local Preservation Organization or to a building actually or potentially eligible for inclusion on a state, local or national historic register, shall be subject to approval by the Local Preservation Organization.
- 4.6.6 The restoration or rehabilitation of an existing building shall not require the provision of (a) parking in addition to that existing or (b) on-site stormwater retention/detention in addition to that existing. Existing parking requirements that exceed those for this Code may be reduced as provided by Tables 10 and 11.

4.7 SPECIAL REQUIREMENTS

- 4.7.1 An Infill Community Plan may designate any of the following Special Requirements:
 - a. A differentiation of the Thoroughfares as A-Grid and B-Grid. Buildings along the A-Grid shall be held to the highest standard of this Code in support of pedestrian activity. Buildings along the B-Grid may be more readily considered for Warrants allowing automobile-oriented standards. The Frontages assigned to the B-Grid shall not exceed 30% of the total length of Frontages within a Pedestrian Shed.
 - b. Designations for Mandatory and/or Recommended Retail Frontage requiring or advising that a building provide a Shopfront at Sidewalk level along the entire length of its Private Frontage. The Shopfront shall be no less than 70% glazed in clear glass and shaded by an awning overlapping the Sidewalk as generally illustrated in Table 7 and specified in Article 5. The first floor shall be confined to Retail use through the depth of the second Layer. (Table 17d.)
 - c. Designations for Mandatory and/or Recommended Gallery Frontage, requiring or advising that a building provide a permanent cover over the Sidewalk, either cantilevered or supported by columns. The Gallery Frontage designation may be combined with a Retail Frontage designation.
 - d. Designations for Mandatory and/or Recommended Arcade Frontage, requiring or advising that a building overlap the Sidewalk such that the first floor Facade is a colonnade. The Arcade Frontage designation may be combined with a Retail Frontage designation.
 - e. A designation for Coordinated Frontage, requiring that the Public Frontage (Table 4A) and Private Frontage (Table 7) be coordinated as a single, coherent landscape and paving design.

- f. Designations for Mandatory and/or Recommended Terminated Vista locations, requiring or advising that the building be provided with architectural articulation of a type and character that responds visually to the location, as approved by the CRC.
- g. A designation for Cross Block Passages, requiring that a minimum 8-foot-wide pedestrian access be reserved between buildings.
- h. A designation for Buildings of Value, requiring that such buildings and structures may be altered or demolished only in accordance with Municipal Preservation Standards and Protocols.

SC22

SMARTCODE VERSION 9.2

5.1 INSTRUCTIONS

- 5.1.1 Lots and buildings located within a New Community Plan or Infill Community Plan governed by this Code and previously approved by the Legislative Body shall be subject to the requirements of this Article.
- 5.1.2 Owners and developers may have the design plans required under this Article prepared on their behalf. Such plans require administrative approval by the CRC.
- 5.1.3 Building and site plans submitted under this Article shall show the following, in compliance with the standards described in this Article:
 - a. For preliminary site and building approval:
 - Building Disposition
 - Building Configuration
 - Building Function
 - Parking Location Standards
 - b. For final approval, in addition to the above:
 - Landscape Standards
 - Signage Standards
 - Special Requirements, if any
 - Hazard Mitigation Standards
 - Natural Drainage Standards
 - Architectural Standards
 - Lighting Standards
 - Sound Standards
 - Visitability Standards
- 5.1.4 Special Districts that do not have provisions within this Code shall be governed by the standards of the pre-existing zoning.

5.2 PRE-EXISTING CONDITIONS

- 5.2.1 Existing buildings and appurtenances that do not conform to the provisions of this Code may continue in use as they are until a Substantial Modification is requested, at which time the CRC shall determine the provisions of this section that shall apply.
- 5.2.2 Existing buildings that have at any time received a certificate of occupancy shall not require upgrade to the current Building Code and when renovated may meet the standards of the code under which they were originally permitted.
- 5.2.3 The modification of existing buildings is permitted By Right if such changes result in greater conformance with the specifications of this Code.
- 5.2.4 Where buildings exist on adjacent Lots, the CRC may require that a proposed building match one or the other of the adjacent Setbacks and heights rather than the provisions of this Code.
- 5.2.5 Any addition to or modification of a Building of Value that has been designated as such by the Local Preservation Organization, or to a building actually or potentially eligible for inclusion on a state, local or national historic register, shall be subject to approval by the Local Preservation Organization.
- 5.2.6 The restoration or rehabilitation of an existing building shall not require the provision of (a) parking in addition to that existing nor (b) on-site stormwater retention/detention in addition to that existing. Existing parking requirements that exceed those for this Code may be reduced as provided by Table 10 and Table 11.

5.3 SPECIAL REQUIREMENTS

- 5.3.1 To the extent that a Regulating Plan for either a New Community Plan or an Infill Community Plan designates any of the following Special Requirements, standards shall be applied as follows:
 - a. Buildings along the A-Grid shall be held to the highest standard of this Code in support of pedestrian activity. Buildings along the B-Grid may be more readily considered for Warrants allowing automobile-oriented standards.
 - b. a Mandatory or Recommended Retail Frontage designation requires or advises that a building provide a Shopfront at Sidewalk level along the entire length of its Private Frontage. The Shopfront shall be no less than 70% glazed in clear glass and shaded by an awning overlapping the Sidewalk as generally illustrated in Table 7. The first floor shall be confined to Retail use through the depth of the second Layer. (Table 17d.)
 - c. a Mandatory or Recommended Gallery Frontage designation requires or advises that a building provide a permanent cover over the Sidewalk, either cantilevered or supported by columns (as generally illustrated in Table 7). A Gallery Frontage may be combined with a Retail Frontage.
 - d. a Mandatory or Recommended Arcade Frontage designation requires or advises that a building overlap the Sidewalk such that the first floor Facade is a colonnade (as generally illustrated in Table 7 and Table 8). The Arcade Frontage may be combined with a Retail Frontage.
 - a Coordinated Frontage designation requires that the Public Frontage (Table 4A) and Private Frontage (Table 7) be coordinated as a single, coherent landscape and paving design.
 - f. a Mandatory or Recommended Terminated Vista designation requires or advises that the building be provided with architectural articulation of a type and character that responds visually to its axial location, as approved by the CRC.
 - g. a Cross Block Passage designation requires that a minimum 8-foot-wide pedestrian access be reserved between buildings.
 - h. a Building of Value designation requires that the building or structure may be altered or demolished only in accordance with Municipal Preservation Standards and Protocols.

5.4 CIVIC ZONES

5.4.1 **G**ENERAL

- a. Civic Zones are designated on Community Plans as Civic Space (CS) or Civic Building (CB).
- b. Parking provisions for Civic Zones shall be determined by Warrant.

5.4.2 Civic Spaces (CS)

a. Civic Spaces shall be generally designed as described in Table 13.

5.4.3 Civic Buildings (CB)

a. Civic Buildings shall not be subject to the requirements of this Article. The particulars of their design shall be determined by Warrant.

5.5 SPECIFIC TO T1 NATURAL ZONE

5.5.1 Buildings in the T1 Natural Zone are permitted only by Variance. Permission to build in T1 and the standards for Article 5 shall be determined concurrently as Variances, in public hearing of the Legislative Body.

SC24

SMARTCODE VERSION 9.2

5.6 BUILDING DISPOSITION

- 5.6.1 **S**PECIFIC TO ZONE **T2**
 - a. Building Disposition shall be determined by Warrant.
- 5.6.2 **SPECIFIC TO ZONES T3, T4, T5, T6**
 - a. Newly platted Lots shall be dimensioned according to Table 14f and Table 15.
 - b. Building Disposition types shall be as shown in Table 9 and Table 14i.
 - c. Buildings shall be disposed in relation to the boundaries of their Lots according to Table 14g, Table 14h, and Table 15.
 - d. One Principal Building at the Frontage, and one Outbuilding to the rear of the Principal Building, may be built on each Lot as shown in Table 17c.
 - e. Lot coverage by building shall not exceed that recorded in Table 14f and Table 15.
 - f. Facades shall be built parallel to a rectilinear Principal Frontage Line or to the tangent of a curved Principal Frontage Line, and along a minimum percentage of the Frontage width at the Setback, as specified as Frontage Buildout on Table 14g and Table 15.
 - g. Setbacks for Principal Buildings shall be as shown in Table 14g and Table 15. In the case of an Infill Lot, Setbacks shall match one of the existing adjacent Setbacks. Setbacks may otherwise be adjusted by Warrant.
 - h. Rear Setbacks for Outbuildings shall be a minimum of 12 feet measured from the centerline of the Rear Alley or Rear Lane easement. In the absence of Rear Alley or Rear Lane, the rear Setback shall be as shown in Table 14h and Table 15.
 - i. To accommodate slopes over ten percent, relief from front Setback requirements is available by Warrant.

5.6.3 Specific to zone **T6**

a. The Principal Entrance shall be on a Frontage Line.

5.7 BUILDING CONFIGURATION

5.7.1 **G**ENERAL TO ZONES **T2**, **T3**, **T4**, **T5**, **T6**

- a. The Private Frontage of buildings shall conform to and be allocated in accordance with Table 7 and Table 14j.
- b. Buildings on corner Lots shall have two Private Frontages as shown in Table
 17. Prescriptions for the second and third Layers pertain only to the Principal Frontage. Prescriptions for the first Layer pertain to both Frontages.
- c. All Facades shall be glazed with clear glass no less than 30% of the first Story.
- d. Building heights, Stepbacks, and Extension Lines shall conform to Table 8 and Table 14j.
- e. Stories may not exceed 14 feet in height from finished floor to finished ceiling, except for a first floor Commercial Function, which shall be a minimum of 11 feet with a maximum of 25 feet. A single floor level exceeding 14 feet, or 25 feet at ground level, shall be counted as two (2) stories. Mezzanines extending beyond 33% of the floor area shall be counted as an additional Story.
- f. In a Parking Structure or garage, each above-ground level counts as a single Story regardless of its relationship to habitable Stories.
- g. Height limits do not apply to Attics or raised basements, masts, belfries, clock towers, chimney flues, water tanks, or elevator bulkheads. Attics shall not exceed 14 feet in height.

5.7.2 **S**PECIFIC TO ZONES **T2**, **T3**, **T4**, **T5**

a. The habitable area of an Accessory Unit within a Principal Building or an Outbuilding shall not exceed 440 square feet, excluding the parking area.

5.7.3 **S**PECIFIC TO ZONE **T3**

- a. No portion of the Private Frontage may Encroach the Sidewalk.
- b. Open porches may Encroach the first Layer 50% of its depth. (Table 17d)
- c. Balconies and bay windows may Encroach the first Layer 25% of its depth except that balconies on porch roofs may Encroach as does the porch.

5.7.4 Specific to zone **T4**

a. Balconies, open porches and bay windows may Encroach the first Layer 50% of its depth. (Table 17d)

5.7.5 Specific to zones T5, T6

- a. Awnings, Arcades, and Galleries may Encroach the Sidewalk to within 2 feet of the Curb but must clear the Sidewalk vertically by at least 8 feet.
- b. Maximum Encroachment heights (Extension Lines) for Arcades shall be as shown on Table 8.
- c. Stoops, Lightwells, balconies, bay windows, and terraces may Encroach the first Layer 100% of its depth. (Table 17d)
- d. Loading docks and service areas shall be permitted on Frontages only by Warrant.
- e. In the absence of a building Facade along any part of a Frontage Line, a Streetscreen shall be built co-planar with the Facade.
- f. Streetscreens should be between 3.5 and 8 feet in height. The Streetscreen may be replaced by a hedge or fence by Warrant. Streetscreens shall have openings no larger than necessary to allow automobile and pedestrian access.
- g. A first level Residential or Lodging Function shall be raised a minimum of 2 feet from average Sidewalk grade.

5.8 BUILDING FUNCTION

5.8.1 **G**ENERAL TO ZONES **T2**, **T3**, **T4**, **T5**, **T6**

a. Buildings in each Transect Zone shall conform to the Functions on Table 10, Table 12 and Table 14I. Functions that do not conform shall require approval by Warrant or Variance as specified on Table 12.

5.8.2 Specific to zones T2, T3

 a. Accessory Functions of Restricted Lodging or Restricted Office shall be permitted within an Accessory Building. See Table 10.

5.8.3 Specific to zones T4, T5

a. Accessory Functions of Limited Lodging or Limited Office shall be permitted within an Accessory Building. See Table 10.

5.8.4 Specific to zones **T5. T6**

- a. First Story Commercial Functions shall be permitted.
- b. Manufacturing Functions within the first Story may be permitted by Variance.

5.9 PARKING AND DENSITY CALCULATIONS

5.9.1 Specific to zones T2, T3

a. Buildable Density on a Lot shall be determined by the actual parking provided within the Lot as applied to the Functions permitted in Table 10 and Table 11.

5.9.2 **SPECIFIC TO ZONES T4, T5, T6**

a. Buildable Density on a Lot shall be determined by the sum of the actual parking

SC26
SMARTCODE VERSION 9.2

- calculated as that provided (1) within the Lot (2) along the parking lane corresponding to the Lot Frontage, and (3) by purchase or lease from a Civic Parking Reserve within the Pedestrian Shed, if available.
- b. The actual parking may be adjusted upward according to the Shared Parking Factor of Table 11 to determine the Effective Parking. The Shared Parking Factor is available for any two Functions within any pair of adjacent Blocks.
- c. Based on the Effective Parking available, the Density of the projected Function may be determined according to Table 10.
- d. Within the overlay area of a Transit Oriented Development (TOD) the Effective Parking may be further adjusted upward by 30%.
- e. The total Density within each Transect Zone shall not exceed that specified by an approved Regulating Plan based on Article 3 or Article 4.
- f. Accessory Units do not count toward Density calculations.
- g. Liner Buildings less than 30 feet deep and no more than two Stories shall be exempt from parking requirements.

5.10 PARKING LOCATION STANDARDS

5.10.1 GENERAL TO ZONES T2, T3, T4, T5, T6

- a. Parking shall be accessed by Rear Alleys or Rear Lanes, when such are available on the Regulating Plan.
- b. Open parking areas shall be masked from the Frontage by a Building or Streetscreen.
- c. For buildings on B-Grids, open parking areas may be allowed unmasked on the Frontage by Warrant, except for corner lots at intersections with the A-Grid.

5.10.2 Specific to zones T2, T3

- a. Open parking areas shall be located at the second and third Lot Layers, except that Driveways, drop-offs and unpaved parking areas may be located at the first Lot Layer. (Table 17d)
- b. Garages shall be located at the third Layer except that side- or rear-entry types may be allowed in the first or second Layer by Warrant.

5.10.3 Specific to zones T3, T4

a. Driveways at Frontages shall be no wider than 10 feet in the first Layer. (Table 3B.f)

5.10.4 Specific to zone **T4**

a. All parking areas and garages shall be located at the second or third Layer. (Table 17d)

5.10.5 Specific to zones T5, T6

- a. All parking lots, garages, and Parking Structures shall be located at the second or third Layer. (Table 17d)
- b. Vehicular entrances to parking lots, garages, and Parking Structures shall be no wider than 24 feet at the Frontage. (Table 3B.f)
- c. Pedestrian exits from all parking lots, garages, and Parking Structures shall be directly to a Frontage Line (i.e., not directly into a building) except underground levels which may be exited by pedestrians directly into a building.
- d. Parking Structures on the A-Grid shall have Liner Buildings lining the first and second Stories.
- e. A minimum of one bicycle rack place shall be provided within the Public or Private Frontage for every ten vehicular parking spaces.

5.11 LANDSCAPE STANDARDS

5.11.1 General to zones T2, T3, T4, T5, T6

a. Impermeable surface shall be confined to the ratio of Lot coverage specified in Table 14f.

5.11.2 **S**PECIFIC TO ZONES **T2**, **T3**, **T4**

 a. The first Layer may not be paved, with the exception of Driveways as specified in Section 5.10.2 and Section 5.10.3. (Table 17d)

5.11.3 **S**PECIFIC TO ZONE **T3**

- a. A minimum of two trees shall be planted within the first Layer for each 30 feet of Frontage Line or portion thereof. (Table 17d)
- b. Trees may be of single or multiple species as shown on Table 6.
- c. Trees shall be naturalistically clustered.
- d. Lawn shall be permitted by Warrant.

5.11.4 Specific to zone **T4**

- a. A minimum of one tree shall be planted within the first Layer for each 30 feet of Frontage Line or portion thereof. (Table 17d)
- b. Trees shall be a single species to match the species of Street Trees on the Public Frontage, or as shown on Table 6.
- c. Lawn shall be permitted By Right.

5.11.5 **S**PECIFIC TO ZONES **T5**, **T6**

- a. Trees shall not be required in the first Layer.
- b. The first Layer may be paved to match the pavement of the Public Frontage.

5.12 SIGNAGE STANDARDS

5.12.1 General to zones T2, T3, T4, T5, T6

- a. There shall be no signage permitted additional to that specified in this section.
- b. The address number, no more than 6 inches measured vertically, shall be attached to the building in proximity to the Principal Entrance or at a mailbox.

5.12.2 **S**PECIFIC TO ZONES **T2**, **T3**

a. Signage shall not be illuminated.

5.12.3 **S**PECIFIC TO ZONES **T4**, **T5**, **T6**

a. Signage shall be externally illuminated, except that signage within the Shopfront glazing may be neon lit.

5.12.4 **S**PECIFIC TO ZONES **T2**, **T3**, **T4**

a. One blade sign for each business may be permanently installed perpendicular to the Facade within the first Layer. Such a sign shall not exceed a total of 4 square feet and shall clear 8 feet above the Sidewalk.

5.12.5 Specific to zones T5, T6

- a. Blade signs, not to exceed 6 square ft. for each separate business entrance, may be attached to and should be perpendicular to the Facade, and shall clear 8 feet above the Sidewalk.
- b. A single external permanent sign band may be applied to the Facade of each building, providing that such sign not exceed 3 feet in height by any length.

SC28

SMART CODE VERSION 9.2

5.18

ARTICLE 5. SMARTCODE MODULES

| 5.7.3d | FOR HAZARD MITIGATION STANDARDS |
|--------|---------------------------------|
| 5.7.6 | FOR HAZARD MITIGATION STANDARDS |
| 5.13 | FOR NATURAL DRAINAGE STANDARDS |
| 5.14 | FOR ARCHITECTURAL STANDARDS |
| 5.15 | FOR LIGHTING STANDARDS |
| 5.16 | FOR SOUND STANDARDS |
| 5.17 | FOR VISITABILITY STANDARDS |
| | |

FOR HAZARD MITIGATION STANDARDS 5.19 FOR HAZARD MITIGATION STANDARDS

SC29 SMARTCODE VERSION 9.2

TABLE 1: Transect Zone Descriptions. This table provides descriptions of the character of each T-zone.



T-1 NATURAL

T-1 Natural Zone consists of lands approximating or reverting to a wilderness condition, including lands unsuitable for settlement due to topography, hydrology or vegetation.

General Character: Natural landscape with some agricultural use

Building Placement: Not applicable
Frontage Types: Not applicable
Typical Building Height: Not applicable
Type of Civic Space: Parks, Greenways

T2

T-2 RURAL

T-2 Rural Zone consists of sparsely settled lands in open or cultivated states. These include woodland, agricultural land, grassland, and irrigable desert. Typical buildings are farmhouses, agricultural buildings, cabins, and villas.

General Character: Primarily agricultural with woodland & wetland and scattered buildings

Building Placement: Variable Setbacks
Frontage Types: Not applicable

Typical Building Height: 1- to 2-Story
Type of Civic Space: Parks, Greenways

T3

T-3 SUB-URBAN

T-3 Sub-Urban Zone consists of low density residential areas, adjacent to higher zones that some mixed use. Home occupations and outbuildings are allowed. Planting is naturalistic and setbacks are relatively deep. Blocks may be large and the roads irregular to accommodate natural conditions.

General Character: Lawns, and landscaped yards surrounding detached single-family

houses; pedestrians occasionally

Building Placement: Large and variable front and side yard Setbacks
Frontage Types: Porches, fences, naturalistic tree planting
Typical Building Height: 1- to 2-Story with some 3-Story

Type of Civic Space: Parks, Greenways

T4

T-4 GENERAL URBAN

T-4 General Urban Zone consists of a mixed use but primarily residential urban fabric. It may have a wide range of building types: single, sideyard, and rowhouses. Setbacks and landscaping are variable. Streets with curbs and sidewalks define medium-sized blocks. General Character: Mix of Houses, Townhouses & small Apartment buildings, with scat-

tered Commercial activity, balance between landscape and buildings;

presence of pedestrians

Building Placement: Shallow to medium front and side yard Setbacks
Frontage Types: Porches, fences, Dooryards

Typical Building Height: 2- to 3-Story with a few taller Mixed Use buildings

Type of Civic Space: Squares, Greens

T5

T-5 LIRBAN CENTER

T-5 Urban Center Zone consists of higher density mixed use building that accommodate etail, offices, rowhouses and apartments. It has a tight network of streets, with wide sidewalks, steady street tree planting and buildings set close to the sidewalks.

General Character: Shops mixed with Townhouses, larger Apartment houses, Offices,

workplace, and Civic buildings; predominantly attached buildings; trees within the public right-of-way; substantial pedestrian activit Shallow Setbacks or none; buildings oriented to street defining a

street wall

Building Placement:

Frontage Types: Stoops, Shopfronts, Galleries
Typical Building Height: 3- to 5-Story with some variation

Type of Civic Space: Parks, Plazas and Squares, median landscaping

T6

T-6 URBAN CORE

T-6 Urban Core Zone consists of the highest density and height, with the greatest variety of uses, and civic buildings of regional importance. It may have larger blocks; streets have steady street tree planting and buildings are set close to wide sidewalks. Typically only large towns and cities have an Urban Core Zone

General Character: Medium to high-Density Mixed Use buildings, entertainment, Civic

and cultural uses. Attached buildings forming a continuous street wall; trees within the public right-of-way; highest pedestrian and

transit activity

Building Placement: Shallow Setbacks or none; buildings oriented to street, defining a

street wall

Frontage Types: Stoops, Dooryards, Forecourts, Shopfronts, Galleries, and Arcades

Typical Building Height: 4-plus Story with a few shorter buildings

Type of Civic Space: Parks, Plazas and Squares; median landscaping

SC30

SMART CODE VERSION 9.2

TABLE 2: Sector/Community Allocation. Table 2 defines the geography, including both natural and infrastructure elements, determining areas that are or are not suitable for development. Specific Community Types of various intensities are allowable in specific Sectors. This table also allocates the proportions of Transect Zones within each Community Type.

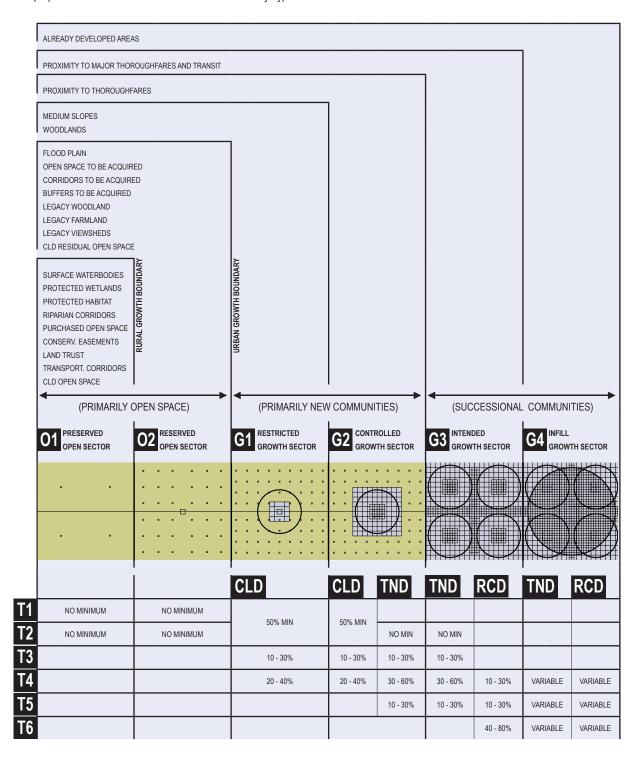


TABLE 3A: Vehicular Lane Dimensions. This table assigns lane widths to Transect Zones. The Design ADT (Average Daily Traffic) is the determinant for each of these sections. The most typical assemblies are shown in Table 3B. Specific requirements for truck and transit bus routes and truck loading shall be decided by Warrant.

| DESIGN SPEED | TRAVEL LANE WIDTH | T1 | T2 | T3 | T4 | T5 | T6 |
|---|--------------------|----|----|-----------|-----------|----|---------|
| Below 20 mph | 8 feet | • | • | • | _ | | |
| 20-25 mph | 9 feet | - | • | - | - | _ | |
| 25-35 mph | 10 feet | - | - | - | - | - | - |
| 25-35 mph | 11 feet | - | - | | | - | - |
| Above 35 mph | 12 feet | - | • | | | - | - |
| DESIGN SPEED | PARKING LANE WIDTH | | | | | | |
| 20-25 mph | (Angle) 18 feet | | | | | - | - |
| 20-25 mph | (Parallel) 7 feet | | | | - | | |
| 25-35 mph | (Parallel) 8 feet | | | - | - | - | - |
| Above 35 mph | (Parallel) 9 feet | | | | | - | - |
| DESIGN SPEED EFFECTIVE TURNING RADIUS (See Table 17b) | | | | | | | le 17b) |
| Below 20 mph | 5-10 feet | | | - | - | - | - |
| 20-25 mph | 10-15 feet | • | • | • | - | • | - |
| 25-35 mph | 15-20 feet | • | • | • | • | • | • |
| Above 35 mph | 20-30 feet | • | • | | | | |

■ BY RIGHT

□ BY WARRANT

SC32
SMARTCODE VERSION 9.2

TABLE 3B: Vehicular Lane/Parking Assemblies. The projected design speeds determine the dimensions of the vehicular lanes and Turning Radii assembled for Thoroughfares.

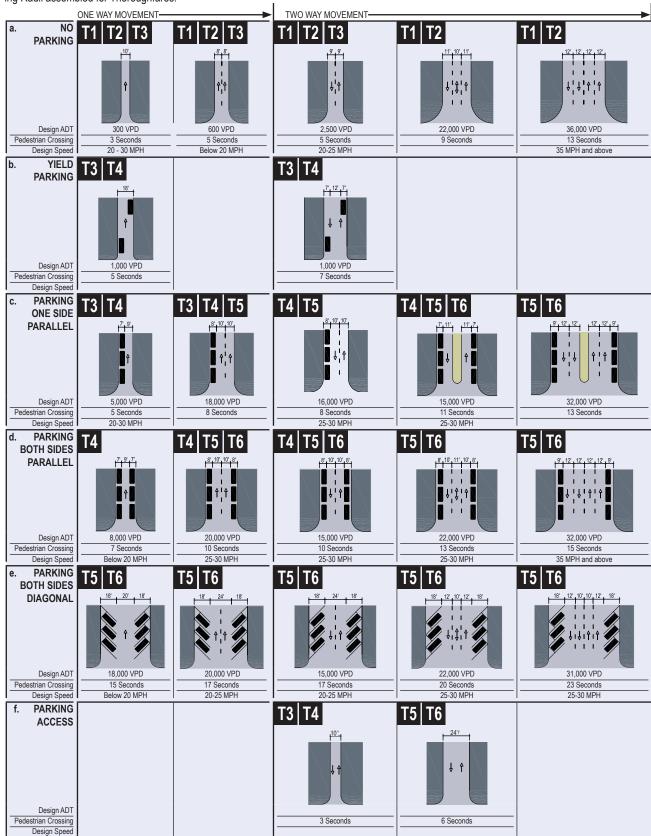


TABLE 4A: Public Frontages - General. The Public Frontage is the area between the private Lot line and the edge of the vehicular lanes. Dimensions are given in Table 4B.

PLAN ■ R.O.W.■ PUBLIC FRONTAGE LOT ▶ PRIVATE FRONTAGE ▶ a. (HW) For Highway: This Frontage has open Swales drained by percolation, Bicycle Trails and no parking. The landscaping consists of the natural condition or multiple species arrayed in naturalistic clusters. Buildings are buffered by distance or berms. b. (RD) For Road: This Frontage has open Swales drained by percolation and a walking Path or Bicycle Trail along one or both sides and Yield parking. The landscaping consists of multiple species arrayed in naturalistic clusters. c. (ST) For Street: This Frontage has raised Curbs drained by inlets and Sidewalks separated from the vehicular lanes by individual or continuous Planters, with parking on one or both sides. The landscaping consists of street trees of a single or alternating species aligned in a regularly spaced Allee, with the exception that Streets with a right-of-way (R.O.W.) width of 40 feet or less are exempt from tree requirements. d. (DR) For Drive: This Frontage has raised Curbs drained by inlets and a wide Sidewalk or paved Path along one side, related to a Greenway or waterfront. It is separated from the vehicular lanes by individual or continuous Planters. The landscaping consists of street trees of a single or alternating species aligned in a regularly spaced Allee. e. (AV) For Avenue: This Frontage has raised Curbs drained by inlets and wide Sidewalks separated from the vehicular lanes by a narrow continuous Planter with parking on both sides. The landscaping consists of a single tree species aligned in a regularly spaced Allee. f. (CS) (AV) For Commercial Street or Avenue: This Frontage has raised Curbs drained by inlets and very wide Sidewalks along both sides separated from the vehicular lanes by separate tree wells with grates and parking on both sides. The landscaping consists of a single tree species aligned with regular spacing where possible, but clears the storefront entrances. g. (BV) For Boulevard: This Frontage has Slip Roads on both sides. It consists of raised Curbs drained by inlets and Sidewalks along both sides, separated from the vehicular lanes by Planters. The landscaping consists of double rows of a single tree species aligned in a regularly spaced Allee.

SC34

SMARTCODE VERSION 9.2

Table 4B: Public Frontages - Specific. This table assembles prescriptions and dimensions for the Public Frontage elements - Curbs, walkways and Planters – relative to specific Thoroughfare types within Transect Zones. Table 4B-a assembles all of the elements for the various street types. Locally appropriate planting species should be filled in to the calibrated Code.


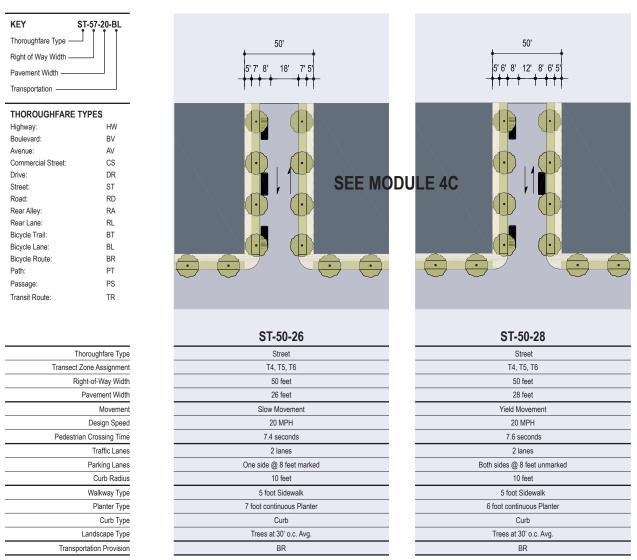


TABLE 4C: Thoroughfare Assemblies. These Thoroughfares are assembled from the elements that appear in Tables 3A and 3B and incorporate the Public Frontages of Table 4A. The key gives the Thoroughfare type followed by the right-of-way width, followed by the pavement width, and in some instances followed by specialized transportation capability.



SC36

SMARTCODE VERSION 9.2

TABLE 5: Public Lighting. Lighting varies in brightness and also in the character of the fixture according to the Transect. The table shows five common types. A listed set of streetlights corresponding to these types would be approved by the utility company and listed on the page.

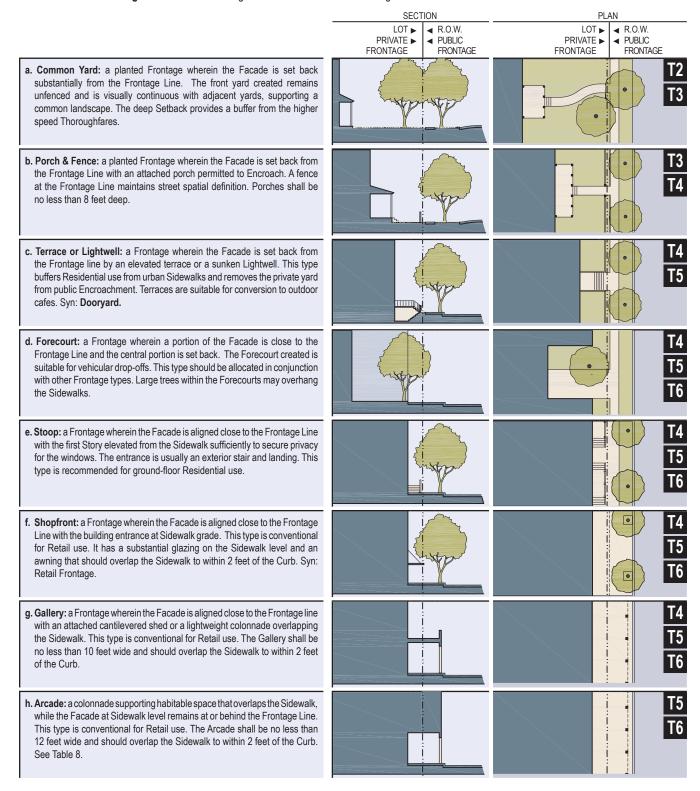
| | T1 | T2 | T3 | T4 | T5 | T6 | SD | Specifications |
|---------------|----|----|----|----|----|----|----|----------------|
| Cobra Head | | | | | | | | |
| Pipe | - | | | | | | | |
| Post | | | | | | | | |
| Column | | | | | | | | |
| Double Column | | | | | | | | |

TABLE 6: Public Planting. This table shows six common types of street tree shapes and their appropriateness within the Transect Zones. The local planning office selects species appropriate for the bioregion.

| | T1 | T2 | T3 | T4 | T5 | T6 | SD | Specific Lighting |
|----------|----|----|-----------|----|-----------|----|----|-------------------|
| Pole | | | | | | | | |
| Oval | | | | | | | | |
| Ball | | | | | | | | |
| Pyramid | | | | | | | | |
| Umbrella | | | | • | | | | |
| Vase | | | | | | | | |

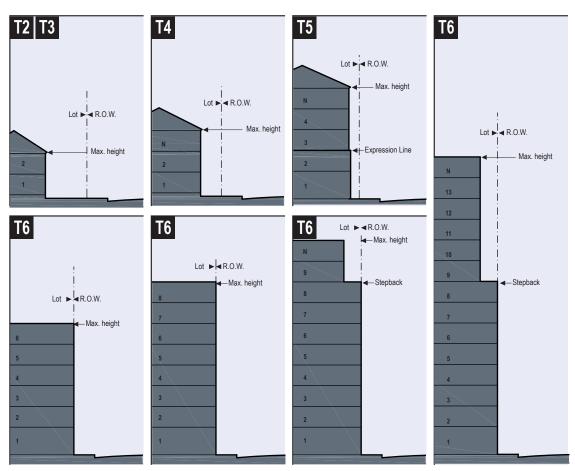
SC38
SMARTCODE VERSION 9.2

TABLE 7: Private Frontages. The Private Frontage is the area between the building Facades and the Lot lines.

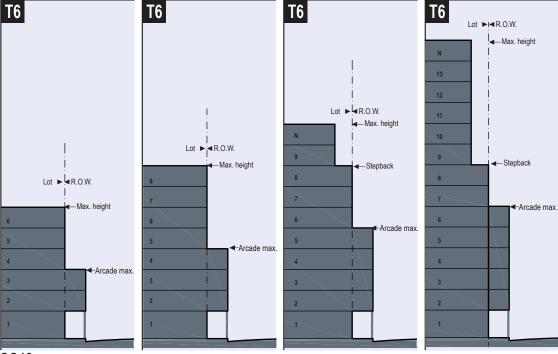


SMART CODE VERSION 9.2

TABLE 8: Building Configuration. This table shows the Configurations for different building heights for each Transect Zone. It must be modified to show actual calibrated heights for local conditions. Recess Lines and Expression Lines shall occur on higher buildings as shown. N = maximum height as specified in Table 14k.



Stepbacks/Arcade Heights. The diagrams below show Arcade Frontages. Diagrams above apply to all other Frontages.



SC40 SMARTCODE VERSION 9.2

TABLE 9: Building Disposition. This table approximates the location of the structure relative to the boundaries of each individual Lot, establishing suitable basic building types for each Transect Zone.

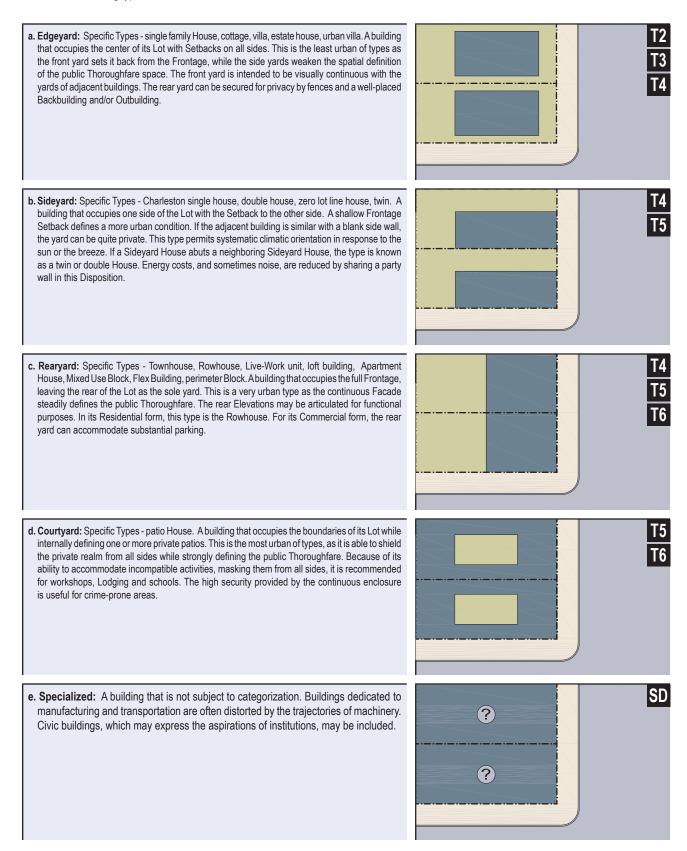


TABLE 10: Building Function. This table categorizes Building Functions within Transect Zones. Parking requirements are correlated to functional intensity. For Specific Function and Use permitted By Right or by Warrant, see Table 12.

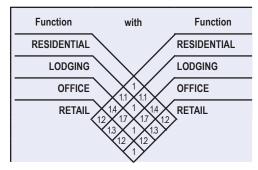
| | T2 T3 | T4 | T5 T6 |
|----------------|---|---|--|
| a. RESIDENTIAL | Restricted Residential: The number of dwellings on each Lot is restricted to one within a Principal Building and one within an Accessory Building, with 2.0 parking places for each. Both dwellings shall be under single ownership. The habitable area of the Accessory Unit shall not exceed 440 sf, excluding the parking area. | Limited Residential: The number of dwellings on each Lot is limited by the requirement of 1.5 parking places for each dwelling, a ratio which may be reduced according to the shared parking standards (See Table 11). | Open Residential: The number of dwellings on each Lot is limited by the requirement of 1.0 parking places for each dwelling, a ratio which may be reduced according to the shared parking standards (See Table 11). |
| b. LODGING | Restricted Lodging: The number of bedrooms available on each Lot for lodging is limited by the requirement of 1.0 assigned parking place for each bedroom, up to five, in addition to the parking requirement for the dwelling. The Lodging must be owner occupied. Food service may be provided in the a.m. The maximum length of stay shall not exceed ten days. | Limited Lodging: The number of bedrooms available on each Lot for lodging is limited by the requirement of 1.0 assigned parking places for each bedroom, up to twelve, in addition to the parking requirement for the dwelling. The Lodging must be owner occupied. Food service may be provided in the a.m. The maximum length of stay shall not exceed ten days. | Open Lodging: The number of bedrooms available on each Lot for lodging is limited by the requirement of 1.0 assigned parking places for each bedroom. Food service may be provided at all times. The area allocated for food service shall be calculated and provided with parking according to Retail Function. |
| c. OFFICE | Restricted Office: The building area available for office use on each Lot is restricted to the first Story of the Principal or the Accessory Building and by the requirement of 3.0 assigned parking places per 1000 square feet of net office space in addition to the parking requirement for each dwelling. | Limited Office: The building area available for office use on each Lot is limited to the first Story of the principal building and/or to the Accessory building, and by the requirement of 3.0 assigned parking places per 1000 square feet of net office space in addition to the parking requirement for each dwelling. | Open Office: The building area available for office use on each Lot is limited by the requirement of 2.0 assigned parking places per 1000 square feet of net office space. |
| d. RETAIL | Restricted Retail: The building area available for Retail use is restricted to one Block corner location at the first Story for each 300 dwelling units and by the requirement of 4.0 assigned parking places per 1000 square feet of net Retail space in addition to the parking requirement of each dwelling. The specific use shall be further limited to neighborhood store, or food service seating no more than 20. | Limited Retail: The building area available for Retail use is limited to the first Story of buildings at corner locations, not more than one per Block, and by the requirement of 4.0 assigned parking places per 1000 square feet of net Retail space in addition to the parking requirement of each dwelling. The specific use shall be further limited to neighborhood store, or food service seating no more than 40. | Open Retail: The building area available for Retail use is limited by the requirement of 3.0 assigned parking places per 1000 square feet of net Retail space. Retail spaces under 1500 square feet are exempt from parking requirements. |
| e. CIVIC | See Table 12 | See Table 12 | See Table 12 |
| f. OTHER | See Table 12 | See Table 12 | See Table 12 |

TABLE 11: Parking Calculations. The Shared Parking Factor for two Functions, when divided into the sum of the two amounts as listed on the Required Parking table below, produces the Effective Parking needed for each site involved in sharing. Conversely, if the Sharing Factor is used as a multiplier, it indicates the amount of building allowed on each site given the parking available.

REQUIRED PARKING (See Table 10)

| | NEGOTILE FARRING (See Table 10) | | | | |
|-------------|---------------------------------|--------------------|--------------------|--|--|
| | T2 T3 | T4 | T5 T6 | | |
| RESIDENTIAL | 2.0 / dwelling | 1.5 / dwelling | 1.0 / dwelling | | |
| LODGING | 1.0 / bedroom | 1.0 / bedroom | 1.0 / bedroom | | |
| OFFICE | 3.0 / 1000 sq. ft. | 3.0 / 1000 sq. ft. | 2.0 / 1000 sq. ft. | | |
| RETAIL | 4.0 / 1000 sq. ft. | 4.0 / 1000 sq. ft. | 3.0 / 1000 sq. ft. | | |
| CIVIC | To be determined by Warrant | | | | |
| OTHER | To be determined by Warrant | | | | |

SHARED PARKING FACTOR



SC42
SMARTCODE VERSION 9.2

Surface Parking Lot Religious Assembly

Municipality

TABLE 12: Specific Function & Use. This table expands the categories of Table 10 to delegate specific Functions and uses within Transect Zones. Table 12 should be customized for local character and requirements.

| a. RESIDENTIAL | T1 | T2 | T3 | T4 | T5 | T6 | SD | f. OTHER: AGRICULTURE | T1 | T2 | T3 | T4 | T 5 | T6 | SD |
|---------------------------------|--|--|--|------------|-----------|----------------|-------------|---|--|--|----------|----------|------------|----------|----|
| Mixed Use Block | | Π | | | • | • | | Grain Storage | • | | | | | | |
| Flex Building | | 1 | | • | • | • | | Livestock Pen | | - | | | | | |
| Apartment Building | | Π | | • | • | • | | Greenhouse | • | - | | | | | |
| Live/Work Unit | | | - | - | • | • | | Stable | • | - | _ | | | | - |
| Row House | | | | • | • | | | Kennel | • | - | | | | _ | 0 |
| Duplex House | | | | - | - | | | f. OTHER: AUTOMOTIVE | | | | | | | |
| Courtyard House | | | | • | • | | | Gasoline | | - | <u> </u> | <u> </u> | - | - | • |
| Sideyard House | | | • | • | • | | | Automobile Service | | <u> </u> | | | | | |
| Cottage | | | • | - | | | | Truck Maintenance | | <u> </u> | <u> </u> | <u> </u> | | | • |
| House | | - | | • | | | | Drive -Through Facility | | | | | | - | - |
| Villa | | • | | | | | | Rest Stop | • | - | | | | | - |
| Accessory Unit | İ | • | | • | • | Ì | | Roadside Stand | • | - | | | | | |
| b. LODGING | • | • | • | • | • | • | • | Billboard | | | | | | | - |
| Hotel (no room limit) | | | | | • | • | | Shopping Center | | | | | | | - |
| Inn (up to 12 rooms) | | 0 | | • | • | • | | Shopping Mall | | | | | | | |
| Bed & Breakfast (up to 5 rooms) | | _ | • | • | • | • | | f. OTHER: CIVIL SUPPORT | | 1 | I _ | _ | _ | _ | |
| S.R.O. hostel | | | - | | | - | | Fire Station | | _ | • | • | • | • | - |
| School Dormitory | | | | • | • | • | • | Police Station | | <u> </u> | <u> </u> | • | • | • | • |
| c. office | | | | | | | | Cemetery | <u> </u> | • | | <u> </u> | l | l | • |
| Office Building | <u> </u> | <u> </u> | | | | | - | Funeral Home | | <u> </u> | <u> </u> | • | • | • | • |
| Live-Work Unit | | | • | • | • | • | | Hospital | | | | <u> </u> | - | - | • |
| d. RETAIL Open-Market Building | 1 | Ι. | | | | | | Medical Clinic | | | | 0 | • | • | • |
| Retail Building | <u> </u> | - | - | , - • | <u> </u> | - | - | f. OTHER: EDUCATION College | | 1 | | | | | _ |
| | <u> </u> | | <u> </u> | - | <u> </u> | <u> </u> | | | | <u> </u> | l I | l | - | - | |
| Display Gallery | <u> </u> | - | | • | <u> </u> | <u> </u> | | High School | | | <u> </u> | <u>"</u> | | | - |
| Restaurant | | <u> </u> | | <u> </u> | 1 | - | - | Trade School | | <u> </u> | l | l _ | - | - | - |
| Kiosk | _ | | <u> </u> | • | • | • | - | Elementary School | <u> </u> | <u> </u> | - | • | • | • | - |
| Push Cart | <u> </u> | <u> </u> | <u> </u> | <u> </u> | <u> </u> | " | - | Other- Childcare Center f. OTHER: INDUSTRIAL | | • | • | • | • | • | |
| Liquor Selling Establishment | <u> </u> | <u> </u> | <u> </u> | <u> </u> | <u> </u> | <u> </u> | - | Heavy Industrial Facility | | 1 | | 1 | | | |
| Adult Entertainment | | | | | | | | Light Industrial Facility | | | | | | | |
| e. CIVIC | 1 | 1 | 1 _ | Ι. | _ | | 1 - | Truck Depot | | <u> </u> | l | l | l | | _ |
| Bus Shelter | - | | | - | • | _ | | | . | | <u> </u> | <u> </u> | l I | | - |
| Convention Center | <u> </u> | | <u> </u> | <u> </u> | <u> </u> | - | • | Laboratory Facility | <u> </u> | <u> </u> | <u> </u> | <u> </u> | l | - | • |
| Conference Center | <u> </u> | <u> </u> | <u> </u> | <u> </u> | <u> </u> | • | • | Water Supply Facility | | <u> </u> | <u> </u> | | <u> </u> | <u> </u> | - |
| Exhibition Center | . | <u> </u> | | <u> </u> | <u> </u> | - | • | Sewer and Waste Facility | | <u> </u> | <u> </u> | <u> </u> | | | • |
| Fountain or Public Art | <u> </u> | • | • | • | • | • | • | Electric Substation | _ | - | <u> </u> | - | - | - | |
| Library | <u> </u> | <u> </u> | | | • | • | • | Wireless Transmitter | - | - | <u> </u> | <u> </u> | <u> </u> | | • |
| Live Theater | <u> </u> | | | | • | • | • | Cremation Facility | | <u> </u> | <u> </u> | <u> </u> | | | • |
| Movie Theater | | | | | • | • | • | Warehouse | | | | | | - | • |
| Museum | | | | | - | • | • | Produce Storage | | | | | | | - |
| Outdoor Auditorium | | | - | | - | - | • | Mini-Storage | | | | | | | • |
| Parking Structure | | | | | • | • | • | | | | | | | | |
| Passenger Terminal | | | | | - | - | • | | | | | BY R | | NIT | |
| Playground | | • | | • | • | | - | | | | | RA M | /ARRA | ΝI | |
| Sports Stadium | | i i | | | | | | | | | | | | | |
| Oporto otavium | 1 | 1 | _ | | | | | | | | | | | | |

a. Park: An atural preserve available for unstructured recreation. A park may be independent of surrounding building Frontages. Its landscape shall consist of Paths and trails, meadows, waterbodies, woodland and open shelters, all naturalistically disposed. Parks may be lineal, following the trajectories of natural corridors. The minimum size shall be 8 acres. Larger parks may be approved by Warrant as Special Districts in all zones.

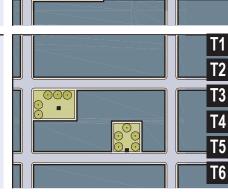
b. Green: An Open Space, available for unstructured recreation. A Green may be spatially defined by landscaping rather than building Frontages. Its landscape shall consist of lawn and trees, naturalistically disposed. The minimum size shall be 1/2 acre and the maximum shall be 8 acres.

c. Square: An Open Space available for unstructured recreation and Civic purposes. A Square is spatially defined by building Frontages. Its landscape shall consist of paths, lawns and trees, formally disposed. Squares shall be located at the intersection of important Thoroughfares. The minimum size shall be 1/2 acre and the maximum shall be 5 acres.

d. Plaza: An Open Space available for Civic purposes and Commercial activities. A Plaza shall be spatially defined by building Frontages. Its landscape shall consist primarily of pavement. Trees are optional. Plazas should be located at the intersection of important Thoroughfares. The minimum size shall be the intersection of important stress. The minimum size shall be the intersection of important stress. The minimum size shall be the intersection of important stress. The minimum size shall be spatially defined by building Frontages. Its landscape shall consist primarily of pavement. Trees are optional. Plazas should be located at the intersection of important stress. The minimum

e. Playground: An Open Space designed and equipped for the recreation of children. A playground should be fenced and may include an open shelter. Playgrounds shall be interspersed within Residential areas and may be placed within a Block. Playgrounds may be included within parks and greens. There shall be no minimum or maximum size.

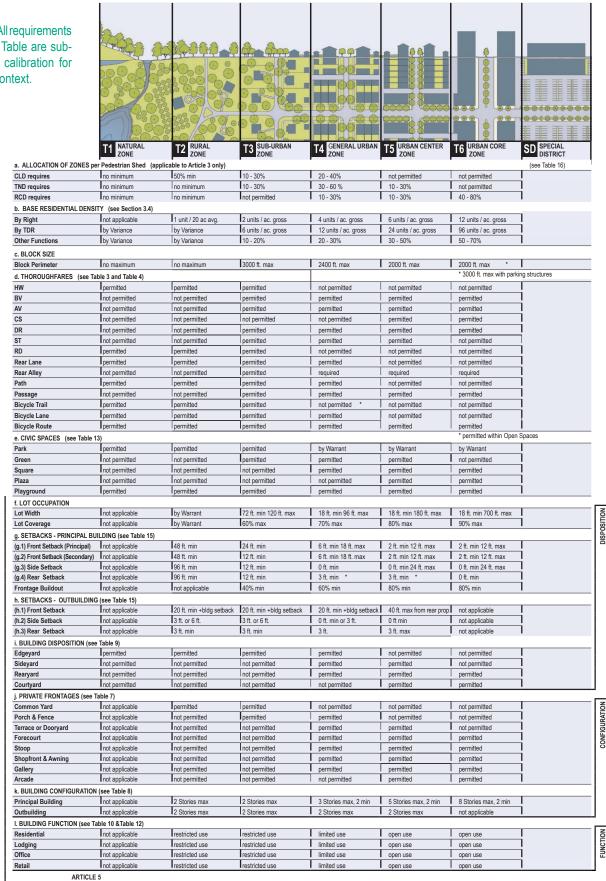
size shall be 1/2 acre and the maximum shall be 2 acres.



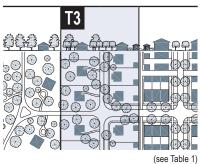
SC44

SMARTCODE VERSION 9.2

Note: All requirements in this Table are subiect to calibration for local context.



ARTICLE 2, 3, 4



(36)

| I. BUILDING FUNCTION (see Table 10 & Table 12) | | | | |
|--|----------------|--|--|--|
| Residential | restricted use | | | |
| Lodging | restricted use | | | |
| Office | restricted use | | | |
| Retail | restricted use | | | |

k. BUILDING CONFIGURATION (see Table 8)

| Principal Building | 2 stories max. |
|------------------------|------------------------|
| Outbuilding | 2 stories max. |
| f. LOT OCCUPATION (see | Table 14f) |
| Lot Width | 72 ft. min 120 ft. max |
| Lot Coverage | 60% max |

i. BUILDING DISPOSITION (see Table 9)

| Edgeyard | permitted |
|-----------|---------------|
| Sideyard | not permitted |
| Rearyard | not permitted |
| Courtyard | not permitted |

g. SETBACKS - PRINCIPAL BUILDING (see Table 14g)

| (g.1) Front Setback Principal | 24 ft. min |
|-------------------------------|--------------------|
| (g.2) Front Setback Secondary | 12 ft min. |
| (g.3) Side Setback | 12 ft min. |
| (g.4) Rear Setback | 12 ft min. |
| Frontage Buildout | 40% min at setback |

h. SETBACKS - OUTBUILDING (see Table 14h)

| (h.1) Front Setback | 20 ft. min. + bldg setback |
|---------------------|----------------------------|
| (h.2) Side Setback | 3 ft. or 6 ft at corner |
| (h.3) Rear Setback | 3 ft. min |

j. PRIVATE FRONTAGES (see Table 7)

| Common Lawn | permitted |
|--------------------|---------------------------|
| Porch & Fence | permitted |
| Terrace or L.C. | not permitted |
| Forecourt | not permitted |
| Stoop | not permitted |
| Shopfront & Awning | not permitted |
| Gallery | not permitted |
| Arcade | not permitted |
| | Refer to Summary Table 14 |

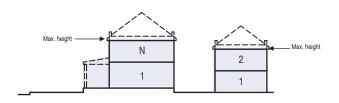
PARKING PROVISIONS

See Table 10 & Table 11 *or 15 ft. from center line of alley

"N" stands for any Stories above those shown, up to the maximum. Refer to metrics for exact minimums and maximums

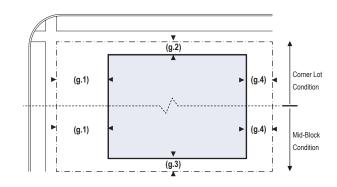
BUILDING CONFIGURATION

- Building height shall be measured in number of Stories, excluding Attics and raised basements.
- Stories may not exceed 14 feet in height from finished floor to finished ceiling, except for a first floor Commercial function which must be a minumum of 11 ft with a maximum of 25 feet.
- 3. Height shall be measured to the eave or roof deck as specified on Table 8.



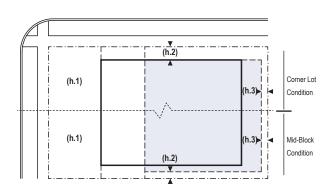
SETBACKS - PRINCIPAL BLDG

- The Facades and Elevations of Principal Buildings shall be distanced from the Lot lines as shown.
- 2. Facades shall be built along the Principal Frontage to the minimum specified width in the table.

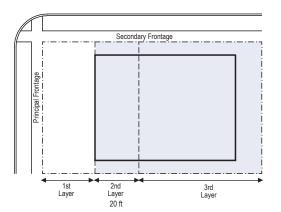


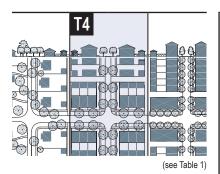
SETBACKS - OUTBUILDING

The Elevation of the Outbuilding shall be distanced from the Lot lines as shown.



- Uncovered parking spaces may be provided within the second and third Layer as shown in the diagram (see Table 17d).
- Covered parking shall be provided within the third Layer as shown in the diagram (see Table 17d). Side-orrear-entry garages may be allowed in the first or second Layer by Warrant.
- Trash containers shall be stored within the third Layer.





I. BUILDING FUNCTION (see Table 10 & Table 12)

| limited use |
|-------------|
| limited use |
| limited use |
| limited use |
| ֡ |

k. BUILDING CONFIGURATION (see Table 8)

| Principal Building | 3 stories max, 2 min |
|--------------------|----------------------|
| Outbuilding | 2 stories max. |
| | |

f. LOT OCCUPATION (see Table 14f)

| Lot Width | 18 ft min 96 ft max |
|--------------|---------------------|
| Lot Coverage | 70% max |

i. BUILDING DISPOSITION (see Table 9)

| Edgeyard | permitted |
|-----------|---------------|
| Sideyard | permitted |
| Rearyard | permitted |
| Courtyard | not permitted |

g. SETBACKS - PRINCIPAL BUILDING (see Table 14g)

| (g.1) Front Setback Principal | 6 ft. min. 18 ft. max. |
|-------------------------------|------------------------|
| (g.2) Front Setback Secondary | 6 ft. min. 18 ft. max |
| (g.3) Side Setback | 0 ft. min. |
| (g.4) Rear Setback | 3 ft. min.* |
| Frontage Buildout | 60% min at setback |

h. SETBACKS - OUTBUILDING (see Table 14h)

| (h.1) Front Setback | 20 ft. min. + bldg. setback |
|---------------------|------------------------------|
| (h.2) Side Setback | 0 ft. min. or 3 ft at corner |
| (h.3) Rear Setback | 3 ft. min |

$\textbf{j. PRIVATE FRONTAGES} \ (\text{see Table 7})$

| | 1 |
|--------------------|---------------------------|
| Common Lawn | not permitted |
| Porch & Fence | permitted |
| Terrace or L.C. | permitted |
| Forecourt | permitted |
| Stoop | permitted |
| Shopfront & Awning | permitted |
| Gallery | permitted |
| Arcade | not permitted |
| | Refer to Summary Table 14 |

PARKING PROVISIONS

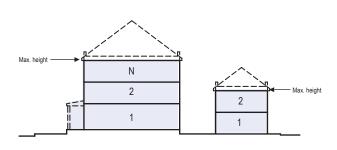
See Table 10 & Table 11

*or 15 ft. from center line of alley

"N" stands for any Stories above those shown, up to the maximum. Refer to metrics for exact minimums and maximums

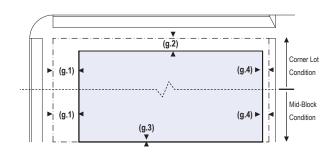
BUILDING CONFIGURATION

- Building height shall be measured in number of Stories, excluding Attics and raised basements.
- Stories may not exceed 14 feet in height from finished floor to finished ceiling, except for a first floor Commercial function which must be a minumum of 11 ft with a maximum of 25 ft.
- 3. Height shall be measured to the eave or roof deck as specified on Table 8.



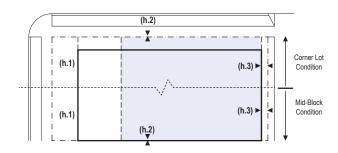
SETBACKS - PRINCIPAL BLDG

- The Facades and Elevations of Principal Buildings shall be distanced from the Lot lines as shown.
- 2. Facades shall be built along the Principal Frontage to the minimum specified width in the table.

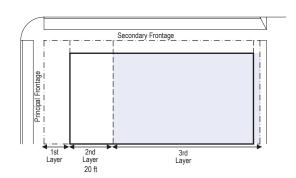


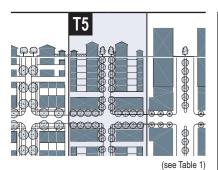
SETBACKS - OUTBUILDING

 The Elevations of the Outbuilding shall be distanced from the Lot lines as shown.



- Uncovered parking spaces may be provided within the third Layer as shown in the diagram (see Table 17d).
- Covered parking shall be provided within the third Layer as shown in the diagram (see Table 17d).
- Trash containers shall be stored within the third Layer.





I. BUILDING FUNCTION (see Table 10 & Table 12)

| Residential | open use |
|-------------|----------|
| Lodging | open use |
| Office | open use |
| Retail | open use |
| | |

k. BUILDING CONFIGURATION (see Table 8)

| Principal Building | 5 stories max. 2 min. |
|------------------------|-----------------------|
| Outbuilding | 2 stories max. |
| f. LOT OCCUPATION (see | Table 14f) |
| Lot Width | 18 ft min 180 ft max |

Lot Coverage 80% max i. BUILDING DISPOSITION (see Table 9)

| | Edgeyard | not permitted |
|--|-----------|---------------|
| | Sideyard | permitted |
| | Rearyard | permitted |
| | Courtyard | permitted |

g. SETBACKS - PRINCIPAL BUILDING (see Table 14g)

| (g.1) Front Setback Principal | 2 ft. min. 12 ft. max. |
|-------------------------------|------------------------|
| (g.2) Front Setback Secondary | 2 ft. min. 12 ft. max. |
| (g.3) Side Setback | 0 ft. min. 24 ft. max. |
| (g.4) Rear Setback | 3 ft. min.* |
| Frontage Buildout | 80% min at setback |

h. SETBACKS - OUTBUILDING (see Table 14h)

| (h.1) Front Setback | 40 ft. max. from rear prop. |
|---------------------|------------------------------|
| (h.2) Side Setback | 0 ft. min. or 2 ft at corner |
| (h.3) Rear Setback | 3 ft. max. |

j. PRIVATE FRONTAGES (see Table 7)

| Common Lawn | not permitted |
|--------------------|---------------------------|
| Porch & Fence | not permitted |
| Terrace or L.C. | permitted |
| Forecourt | permitted |
| Stoop | permitted |
| Shopfront & Awning | permitted |
| Gallery | permitted |
| Arcade | permitted |
| | Refer to Summary Table 14 |

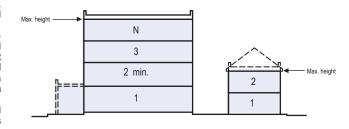
PARKING PROVISIONS

See Table 10 & Table 11 *or 15 ft. from center line of alley

"N" stands for any Stories above those shown, up to the maximum. Refer to metrics for exact minimums and maximums

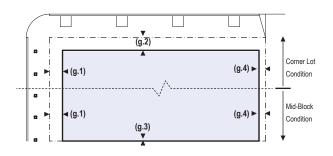
BUILDING CONFIGURATION

- Building height shall be measured in number of Stories, excluding Attics and raised basements.
- Stories may not exceed 14 feet in height from finished floor to finished ceiling, except for a first floor Commercial function which must be a minumum of 11 ft with a maximum of 25 ft.
- 3. Height shall be measured to the eave or roof deck as specified on Table 8.
- 4. Expression Lines shall be as shown on Table 8.



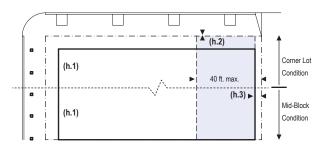
SETBACKS - PRINCIPAL BLDG 1. The Facades and Elevations

- of Principal Buildings shall be distanced from the Lot lines as shown.
- Facades shall be built along the Principal Frontage to the minimum specified width in the table.

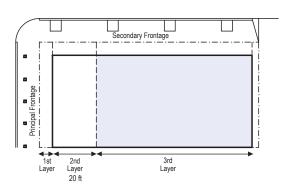


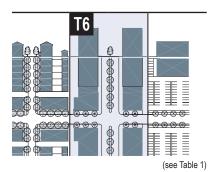
SETBACKS - OUTBUILDING

The Elevations of the Outbuilding shall be distanced from the Lot lines as shown.



- Uncovered parking spaces may be provided within the third Layer as shown in the diagram (see Table 17d).
- 2. Covered parking shall be provided within the third Layer as shown in the diagram (see Table 17d).
- Trash containers shall be stored within the third Layer.





I. BUILDING FUNCTION (see Table 10 & Table 12)

| Residential | open use |
|-------------|----------|
| Lodging | open use |
| Office | open use |
| Retail | open use |

k. BUILDING CONFIGURATION (see Table 8)

| Principal Building | 8 stories max. 2 min. | | |
|----------------------------------|-----------------------|--|--|
| Outbuilding | N/A | | |
| f LOT OCCUPATION (see Table 14f) | | | |

T. LOT OCCUPATION (see Table 141)

| Lot Width | 18 ft. min 700 ft. max | | | |
|--------------|------------------------|--|--|--|
| Lot Coverage | 90% max | | | |

i. BUILDING DISPOSITION (see Table 9)

| Edgeyard | not permitted |
|-----------|---------------|
| Sideyard | not permitted |
| Rearyard | permitted |
| Courtyard | permitted |

g. SETBACKS - PRINCIPAL BUILDING (see Table 14g)

| (g.1) Front Setback Principal | 2 ft. min. 12 ft. max. | | | |
|-------------------------------|------------------------|--|--|--|
| (g.2) Front Setback Secondary | 2 ft. min. 12 ft. max. | | | |
| (g.3) Side Setback | 0 ft. min. 24 ft. max. | | | |
| (g.4) Rear Setback | 0 ft. min. | | | |
| Frontage Buildout | 80% min. at setback | | | |
| | | | | |

h. SETBACKS - OUTBUILDING (see Table 14h)

| Front Setback | N/A |
|---------------|-----|
| Side Setback | N/A |
| Rear Setback | N/A |

j. PRIVATE FRONTAGES (see Table 7)

| Common Lawn | not permitted |
|--------------------|---------------|
| Porch & Fence | not permitted |
| Terrace or L.C. | not permitted |
| Forecourt | permitted |
| Stoop | permitted |
| Shopfront & Awning | permitted |
| Gallery | permitted |
| Arcade | permitted |
| | |

Refer to Summary Table 14

PARKING PROVISIONS

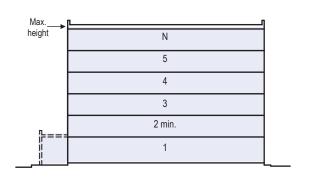
See Table 10 & Table 11

*or 15 ft. from center line of alley

"N" stands for any Stories above those shown, up to the maximum. Refer to metrics for exact minimums and maximums

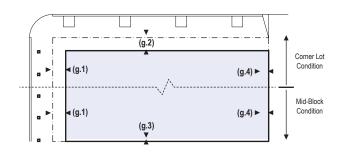
BUILDING CONFIGURATION

- Building height shall be measured in number of Stories, excluding Attics and raised basements.
- Stories may not exceed 14 feet in height from finished floor to finished ceiling, except for a first floor Commercial Function which must be a minumum of 11 ft with with a maximum of 25 ft.
- 3. Height shall be measured to the eave or roof deck as specified on Table 8.
- 4. Stepbacks, Recess Lines, and Extension Lines shall be as shown on Table 8.

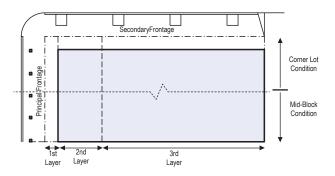


SETBACKS - PRINCIPAL BLDG

- The Facades and Elevations of Principal Buildings shall be distanced from the Lot lines as shown.
- 2. Facades shall be built along the Principal Frontage to the minimum specified width in the table.



- Uncovered parking spaces may be provided within the third Layer as shown in the diagram (see Table 17d).
- Covered parking shall be provided within the third Layer as shown in the diagram (see Table 17d).
- Trash containers shall be stored within the third Layer.

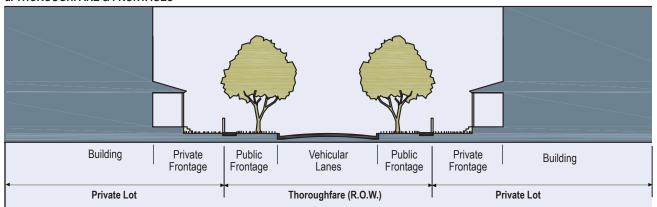


The metrics for each column of this table (SD1, SD2, etc.) are to be filled in for each Special District as they currently exist, or as they are permitted. More pages can be added. Special Districts that do not have provisions within this Code shall be governed by the standards of the pre-existing zoning.

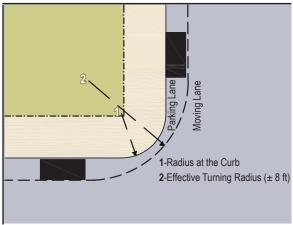
| SD1 | SD | 2 SD | SD | O4 SE | D5 SE | SD SD | 7 |
|----------------------------------|-----------------|--------------|----|----------|-------|-------|--------------|
| a. ALLOCATION OF | ZONES | | | | | | |
| CLD | Х | | | | | | |
| | Х | ! | ! | | | | 1 |
| TOD | Χ | | | | | | 1 |
| b. BASE RESIDENT | TIAL DENSITY | | | | | | |
| | X | | | | | | |
| | Х | i | i | i | i | i | i |
| | Х | i | i | i | i | i | i |
| | | • | • | • | • | • | • |
| c. BLOCK SIZE | | | | | | _ | |
| Block Perimeter | χ | l | I | | ı | | <u> </u> |
| d. THOROUGHFARE | S | | | | | | |
| | Х | | | | | | |
| | Х | 1 | | 1 | | | 7 |
| | Х | | | T | | | 7 |
| | Х | 1 | | 1 | | | 7 |
| | Х | | I | T | I | | 7 |
| ST | Х | | | | | | 7 |
| RD | Х | | 1 | | T | | 7 |
| Rear Lane | х | | | | | | 7 |
| | X | i e | i | i | i | | i |
| | х | | | i | İ | | i |
| | X | | İ | İ | T | | 1 |
| | Х | i i | i | i | i | İ | i |
| | Х | İ | İ | i | İ | İ | i |
| | Х | i i | i | i | i | i | i |
| e. CIVIC SPACES | | - | • | <u> </u> | • | • | : |
| | Х | | | | | | |
| | X | i | i | i | i | i | i |
| | Х | i | i | i | i | i | i |
| | Х | i i | i | i | i | i | i |
| | Х | Ì | Ì | İ | Ì | Ì | i |
| | | • | | _ | | | |
| f. LOT OCCUPATION | | | | | _ | 1 | 1 |
| | Х | 1 | 1 | 1 | 1 | 1 | - |
| Lot Coverage | Х | I | 1 | | 1 | | |
| g. SETBACKS - PRIM | NCIPAL BUILDING | | | | | | |
| | Х | | | | | | 1 |
| Side Setback | Х | | | | | I | 1 |
| Rear Setback | Х | | | | | | 1 |
| h. BUILDING Dispos | ltion | | | | | | |
| | Х | 1 | 1 | 1 | 1 | 1 | 1 |
| | X | i | i | i | i | i | i |
| | X | i | i | i | i | i | i |
| | | • | • | • | • | • | • |
| i. PRIVATE FRONTA | | | | | | | |
| | Х | | | | | 1 | |
| | Х | | | | | | |
| Terrace, Dooryard | | 1 | | | | | 1 |
| | Х | 1 | | | | 1 | 1 |
| | Х | | | 1 | 1 | 1 | 1 |
| | X | | | 1 | | | 1 |
| | Х | | | 1 | 1 | | 1 |
| | Х | | 1 | | 1 | | 1 |
| Parking Lot | Х | | 1 | 1 | I | | I |
| j. BUILDING CONFIG | GURATION | | | | | | |
| Principal Building | Х | | | | | | 1 |
| | Х | 1 | 1 | T | T | | 7 |
| Outbuilding | | | | | | | |
| | | | | | | | |
| k. BUILDING FUNCT | | | | | | | |
| k. BUILDING FUNCT | Х | | | | | | |
| k. BUILDING FUNCT Residential | | I | | I I | 1 | 1 |]]] |

SC50
SMARTCODE VERSION 9.2

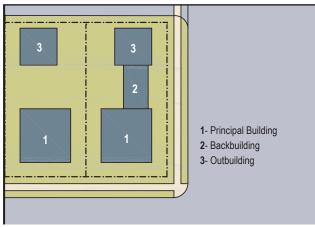
a. THOROUGHFARE & FRONTAGES



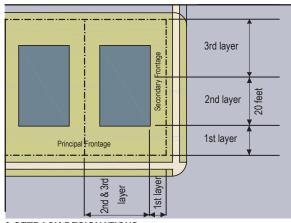
b. TURNING RADIUS



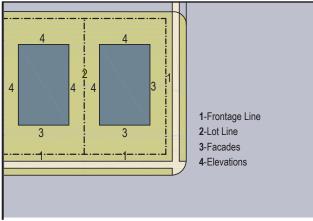
c. BUILDING DISPOSITION



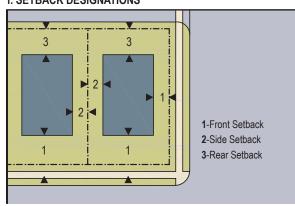
d. LOT LAYERS



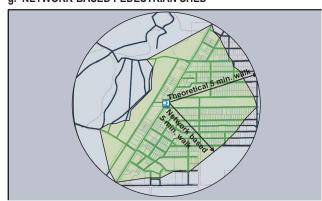
e. FRONTAGE & LOT LINES



f. SETBACK DESIGNATIONS



g. NETWORK-BASED PEDESTRIAN SHED



DEFINITIONS

This Article provides definitions for terms in this Code that are technical in nature or that otherwise may not reflect a common usage of the term. If a term is not defined in this Article, then the CRC shall determine the correct definition. Items in italics refer to *Articles*. *Sections*, or *Tables* in the SmartCode.

A-Grid: cumulatively, those Thoroughfares that by virtue of their pre-existing pedestrian-supportive qualities, or their future importance to pedestrian connectivity, are held to the highest standards prescribed by this Code. See B-Grid. (Syn: primary grid.)

Accessory Building: an Outbuilding with an Accessory Unit.

Accessory Unit: an Apartment not greater than 440 square feet sharing ownership and utility connections with a Principal Building; it may or may not be within an Outbuilding. See Table 10 and Table 17. (Syn: ancillary unit)

Adjusted Pedestrian Shed: a Pedestrian Shed that has been adjusted according to Section 3.2, creating the regulatory boundary of a Community Unit.

Affordable Housing: dwellings consisting of rental or for-sale units that have a rent (including utilities) or mortgage payment typically no more than 30% of the income of families earning no more than 80% of median incomes by family size for the county. (Alt. definition: rental or for-sale dwellings that are economically within the means of the starting salary of a local elementary school teacher.)

Allee: a regularly spaced and aligned row of trees usually planted along a Thoroughfare or Path.

Apartment: a Residential unit sharing a building and a Lot with other units and/or uses; may be for rent, or for sale as a condominium.

Arcade: a Private Frontage conventional for Retail use wherein the Facade is a colonnade supporting habitable space that overlaps the Sidewalk, while the Facade at Sidewalk level remains at the Frontage Line.

Attic: the interior part of a building contained within a pitched roof structure.

Avenue (AV): a Thoroughfare of high vehicular capacity and low to moderate speed, acting as a short distance connector between urban centers, and usually equipped with a landscaped median.

B-Grid: cumulatively, those Thoroughfares that by virtue of their use, location, or absence of pre-existing pedestrian-supportive qualities, may meet a standard lower than that of the A-Grid. See **A-Grid.** (Syn: secondary grid.)

BRT: see Bus Rapid Transit.

Backbuilding: a single-Story structure connecting a Principal Building to an Outbuilding. See *Table 17*.

Base Density: the number of dwelling units per acre before adjustment for other Functions and/or TDR. See **Density.**

Bed and Breakfast: an owner-occupied Lodging type offering 1 to 5 bedrooms, permitted to serve breakfast in the mornings to guests.

Bicycle Lane (BL): a dedicated lane for cycling within a moderate-speed vehicular Thoroughfare, demarcated by striping.

SC52

Bicycle Route (BR): a Thoroughfare suitable for the shared use of bicycles and automobiles moving at low speeds.

Bicycle Trail (BT): a bicycle way running independently of a vehicular Thoroughfare.

Block: the aggregate of private Lots, Passages, Rear Alleys and Rear Lanes, circumscribed by Thoroughfares.

Block Face: the aggregate of all the building Facades on one side of a Block.

Boulevard (BV): a Thoroughfare designed for high vehicular capacity and moderate speed, traversing an Urbanized area. Boulevards are usually equipped with Slip Roads buffering Sidewalks and buildings.

Brownfield: an area previously used primarily as an industrial site.

Bus Rapid Transit: a rubber tire system with its own right-of-way or dedicated lane along at least 70% of its route, providing transit service that is faster than a regular bus.

By Right: characterizing a proposal or component of a proposal for a Community Plan or Building Scale Plan (*Article 3, Article 4, or Article 5*) that complies with the SmartCode and is permitted and processed administratively, without public hearing. See **Warrant** and **Variance**.

CLD or **Clustered Land Development:** a Community Unit type structured by a Standard Pedestrian Shed oriented toward a Common Destination such as a general store, Meeting Hall, schoolhouse, or church. CLD takes the form of a small settlement standing free in the countryside. *See Table 2 and Table 14a.* (Syn: Hamlet, Conservation Land Development, cluster)

CRC: Consolidated Review Committee.

Civic: the term defining not-for-profit organizations dedicated to arts, culture, education, recreation, government, transit, and municipal parking.

Civic Building: a building operated by not-for-profit organizations dedicated to arts, culture, education, recreation, government, transit, and municipal parking, or for use approved by the legislative body.

Civic Parking Reserve: Parking Structure or parking lot within a quarter-mile of the site that it serves. See Section 5.9.2.

Civic Space: an outdoor area dedicated for public use. Civic Space types are defined by the combination of certain physical constants including the relationships among their intended use, their size, their landscaping and their Enfronting buildings. See Table 13.

Civic Zone: designation for public sites dedicated for Civic Buildings and Civic Space.

Commercial: the term collectively defining workplace, Office, Retail, and Lodging Functions.

Common Destination: An area of focused community activity, usually defining the approximate center of a Pedestrian Shed. It may include without limitation one or more of the following: a Civic Space, a Civic Building, a Commercial center, or a transit station, and may act as the social center of a neighborhood.

Common Yard: a planted Private Frontage wherein the Facade is set back from the Frontage line. It is visually continuous with adjacent yards. See *Table 7*.

Community Unit: a regulatory category defining the physical form, Density, and extent of a settlement. The three Community Unit types addressed in this Code are

CLD, TND, and RCD. Variants of TND and RCD for Infill (Article 4) are called Infill TND and Infill RCD. The TOD Community Unit type may be created by an overlay on TND or RCD.

Configuration: the form of a building, based on its massing, Private Frontage, and height.

Consolidated Review Committee (CRC): Usually part of the Planning Office, a CRC is comprised of a representative from each of the various regulatory agencies that have jurisdiction over the permitting of a project, as well as a representative of the Development and Design Center. See Section 1.4.3.

Corridor: a lineal geographic system incorporating transportation and/or Greenway trajectories. A transportation Corridor may be a lineal Transect Zone.

Cottage: an Edgeyard building type. A single-family dwelling, on a regular Lot, often shared with an Accessory Building in the back yard.

Courtyard Building: a building that occupies the boundaries of its Lot while internally defining one or more private patios. See *Table 9*.

Curb: the edge of the vehicular pavement that may be raised or flush to a Swale. It usually incorporates the drainage system. See Table 4A and Table 4B.

DDC: Development and Design Center.

Density: the number of dwelling units within a standard measure of land area.

Design Speed: is the velocity at which a Thoroughfare tends to be driven without the constraints of signage or enforcement. There are four ranges of speed: Very Low: (below 20 MPH); Low: (20-25 MPH); Moderate: (25-35 MPH); High: (above 35 MPH). Lane width is determined by desired Design Speed. *See Table 3A*.

Developable Areas: lands other than those in the O-1 Preserved Open Sector.

Development and Design Center (DDC): A component of the Planning Office assigned to advise on the use of this Code and to aid in the design of the Communities and buildings based on it.

Disposition: the placement of a building on its Lot. See Table 9 and Table 17.

Dooryard: a Private Frontage type with a shallow Setback and front garden or patio, usually with a low wall at the Frontage Line. *See Table 7.* (Variant: **Lightwell,** light court.)

Drive: a Thoroughfare along the boundary between an Urbanized and a natural condition, usually along a waterfront, Park, or promontory. One side has the urban character of a Thoroughfare, with Sidewalk and building, while the other has the qualities of a Road or parkway, with naturalistic planting and rural details.

Driveway: a vehicular lane within a Lot, often leading to a garage. See Section 5.10 and Table 3B-f.

Edgeyard Building: a building that occupies the center of its Lot with Setbacks on all sides. See *Table 9.*

Effective Parking: the amount of parking required for Mixed Use after adjustment by the Shared Parking Factor. *See Table 11.*

Effective Turning Radius: the measurement of the inside Turning Radius taking parked cars into account. See *Table 17*.

Elevation: an exterior wall of a building not along a Frontage Line. See *Table 17*. See: **Facade.**

SC54

SMARTCODE VERSION 9.2

Encroach: to break the plane of a vertical or horizontal regulatory limit with a structural element, so that it extends into a Setback, into the Public Frontage, or above a height limit.

Encroachment: any structural element that breaks the plane of a vertical or horizontal regulatory limit, extending into a Setback, into the Public Frontage, or above a height limit.

Enfront: to place an element along a Frontage, as in "porches Enfront the street."

Estate House: an Edgeyard building type. A single-family dwelling on a very large Lot of rural character, often shared by one or more Accessory Buildings. (Syn: country house, villa)

Expression Line: a line prescribed at a certain level of a building for the major part of the width of a Facade, expressed by a variation in material or by a limited projection such as a molding or balcony. See *Table 8*. (Syn: transition line.)

Extension Line: a line prescribed at a certain level of a building for the major part of the width of a Facade, regulating the maximum height for an Encroachment by an Arcade Frontage. *See Table 8.*

Facade: the exterior wall of a building that is set along a Frontage Line. See **Elevation**.

Forecourt: a Private Frontage wherein a portion of the Facade is close to the Frontage Line and the central portion is set back. *See Table 7*.

Frontage: the area between a building Facade and the vehicular lanes, inclusive of its built and planted components. Frontage is divided into **Private Frontage** and **Public Frontage.** See Table 4A and Table 7.

Frontage Line: a Lot line bordering a Public Frontage. Facades facing Frontage Lines define the public realm and are therefore more regulated than the Elevations facing other Lot Lines. *See Table 17*.

Function: the use or uses accommodated by a building and its Lot, categorized as *Restricted*, *Limited*, or *Open*, according to the intensity of the use. *See Table 10 and Table 12*.

Gallery: a Private Frontage conventional for Retail use wherein the Facade is aligned close to the Frontage Line with an attached cantilevered shed or lightweight colonnade overlapping the Sidewalk. See Table 7.

GIS (**Geographic Information System**): a computerized program in widespread municipal use that organizes data on maps. The protocol for preparing a *Regional Plan* should be based on GIS information. See Section 2.1.

Green: a Civic Space type for unstructured recreation, spatially defined by landscaping rather than building Frontages. See Table 13.

Greenfield: an area that consists of open or wooded land or farmland that has not been previously developed.

Greenway: an Open Space Corridor in largely natural conditions which may include trails for bicycles and pedestrians.

Greyfield: an area previously used primarily as a parking lot. Shopping centers and shopping malls are typical Greyfield sites. (Variant: Grayfield.)

Growth Sector: one of four Sectors where development is permitted By Right in the SmartCode, three for New Communities and one for Infill. See Article 2.

Hamlet: See CLD. (Syn: cluster, settlement.)

Highway: a rural and suburban Thoroughfare of high vehicular speed and capacity. This type is allocated to the more rural Transect Zones (T-1, T-2, and T-3).

Home Occupation: non-Retail Commercial enterprises. The work quarters should be invisible from the Frontage, located either within the house or in an Outbuilding. Permitted activities are defined by the Restricted Office category. See *Table 10*.

House: an Edgeyard building type, usually a single-family dwelling on a large Lot, often shared with an Accessory Building in the back yard. (Syn: single.)

Infill: *noun* - new development on land that had been previously developed, including most Greyfield and Brownfield sites and cleared land within Urbanized areas. *verb*- to develop such areas.

Infill RCD: a Community Unit type within an Urbanized, Greyfield, or Brownfield area based on a Long or Linear Pedestrian Shed and consisting of T-4, T-5, and/or T-6 Zones. An Infill RCD is permitted By Right in the G-4 Infill Growth Sector and is regulated by Article 4. *See Section 4.2.3.* (Var: downtown.)

Infill TND: a Community Unit type within an Urbanized, Greyfield, or Brownfield area based on a Standard Pedestrian Shed and consisting of T-3, T-4, and/or T-5 Zones. An Infill TND is permitted By Right in the G-4 Infill Growth Sector and is regulated by Article 4. See Section 4.2.2. (Var. neighborhood.)

Inn: a Lodging type, owner-occupied, offering 6 to 12 bedrooms, permitted to serve breakfast in the mornings to guests. *See Table 10.*

Layer: a range of depth of a Lot within which certain elements are permitted. See *Table 17*.

Lightwell: A Private Frontage type that is a below-grade entrance or recess designed to allow light into basements. See *Table 7*. (Syn: light court.)

Linear Pedestrian Shed: A Pedestrian Shed that is elongated along an important Mixed Use Corridor such as a main street. A Linear Pedestrian Shed extends approximately 1/4 mile from each side of the Corridor for the length of its Mixed Use portion. The resulting area is shaped like a lozenge. It may be used to structure a TND, RCD, Infill TND, or Infill RCD. (Syn: elongated pedestrian shed.)

Liner Building: a building specifically designed to mask a parking lot or a Parking Structure from a Frontage.

Live-Work: a Mixed Use unit consisting of a Commercial and Residential Function. The Commercial Function may be anywhere in the unit. It is intended to be occupied by a business operator who lives in the same structure that contains the Commercial activity or industry. See **Work-Live.** (Syn.: flexhouse.)

Lodging: premises available for daily and weekly renting of bedrooms. See *Table 10 and Table 12.*

Long Pedestrian Shed: a Pedestrian Shed that is an average 1/2 mile radius or 2640 feet, used when a transit stop (bus or rail) is present or proposed as the Common Destination. A Long Pedestrian Shed represents approximately a ten-minute walk at a leisurely pace. It is applied to structure an RCD Community Unit type. See **Pedestrian Shed.**

Lot: a parcel of land accommodating a building or buildings of unified design. The size of a Lot is controlled by its width in order to determine the grain (i.e., fine grain or coarse grain) of the urban fabric.

SC56
SMARTCODE VERSION 9.2

Lot Line: the boundary that legally and geometrically demarcates a Lot.

Lot Width: the length of the Principal Frontage Line of a Lot.

Main Civic Space: the primary outdoor gathering place for a community. The Main Civic Space is often, but not always, associated with an important Civic Building.

Manufacturing: premises available for the creation, assemblage and/or repair of artifacts, using table-mounted electrical machinery or artisanal equipment, and including their Retail sale.

Meeting Hall: a building available for gatherings, including conferences, that accommodates at least one room equivalent to a minimum of 10 square feet per projected dwelling unit within the Pedestrian Shed in which it is located.

Mixed Use: multiple Functions within the same building through superimposition or adjacency, or in multiple buildings by adjacency, or at a proximity determined by Warrant.

Net Site Area: all developable land within a site including Thoroughfares but excluding land allocated as Civic Zones.

Network Pedestrian Shed: a Pedestrian Shed adjusted for average walk times along Thoroughfares. This type may be used to structure Infill Community Plans. See *Table 17*.

Office: premises available for the transaction of general business but excluding Retail, artisanal and Manufacturing uses. *See Table 10.*

Open Space: land intended to remain undeveloped; it may be for Civic Space.

Outbuilding: an Accessory Building, usually located toward the rear of the same Lot as a Principal Building, and sometimes connected to the Principal Building by a Backbuilding. See Table 17.

Park: a Civic Space type that is a natural preserve available for unstructured recreation. See Table 13.

Parking Structure: a building containing one or more Stories of parking above grade.

Passage (PS): a pedestrian connector, open or roofed, that passes between buildings to provide shortcuts through long Blocks and connect rear parking areas to Frontages.

Path (PT): a pedestrian way traversing a Park or rural area, with landscape matching the contiguous Open Space, ideally connecting directly with the urban Sidewalk network.

Pedestrian Shed: An area that is centered on a Common Destination. Its size is related to average walking distances for the applicable Community Unit type. Pedestrian Sheds are applied to structure Communities. See **Standard, Long, Linear** or **Network Pedestrian Shed.** (Syn: walkshed, walkable catchment.)

Planter: the element of the Public Frontage which accommodates street trees, whether continuous or individual.

Plaza: a Civic Space type designed for Civic purposes and Commercial activities in the more urban Transect Zones, generally paved and spatially defined by building Frontages.

Principal Building: the main building on a Lot, usually located toward the Frontage. See *Table 17*.

Principal Entrance: the main point of access for pedestrians into a building.

Principal Frontage: On corner Lots, the Private Frontage designated to bear the address and Principal Entrance to the building, and the measure of minimum Lot width. Prescriptions for the parking Layers pertain only to the Principal Frontage. Prescriptions for the first Layer pertain to both Frontages of a corner Lot. See **Frontage.**

Private Frontage: the privately held Layer between the Frontage Line and the Principal Building Facade. See *Table 7 and Table 17*.

Public Frontage: the area between the Curb of the vehicular lanes and the Frontage Line. See *Table 4A and Table 4B*.

RCD: see Regional Center Development.

Rear Alley (RA): a vehicular way located to the rear of Lots providing access to service areas, parking, and Outbuildings and containing utility easements. Rear Alleys should be paved from building face to building face, with drainage by inverted crown at the center or with roll Curbs at the edges.

Rear Lane (RL): a vehicular way located to the rear of Lots providing access to service areas, parking, and Outbuildings and containing utility easements. Rear Lanes may be paved lightly to Driveway standards. The streetscape consists of gravel or landscaped edges, has no raised Curb, and is drained by percolation.

Rearyard Building: a building that occupies the full Frontage Line, leaving the rear of the Lot as the sole yard. *See Table 9.* (Var: Rowhouse, Townhouse, Apartment House)

Recess Line: a line prescribed for the full width of a Facade, above which there is a Stepback of a minimum distance, such that the height to this line (not the overall building height) effectively defines the enclosure of the Enfronting public space. Var: Extension Line. See Table 8.

Regional Center: Regional Center Development or RCD.

Regional Center Development (RCD): a Community Unit type structured by a Long Pedestrian Shed or Linear Pedestrian Shed, which may be adjoined without buffers by one or several Standard Pedestrian Sheds, each with the individual Transect Zone requirements of a TND. RCD takes the form of a high-Density Mixed Use center connected to other centers by transit. See **Infill RCD**, *Table 2 and Table 14a*. (Var: town center, downtown. Syn: **Regional Center**)

Regulating Plan: a Zoning Map or set of maps that shows the Transect Zones, Civic Zones, Special Districts if any, and Special Requirements if any, of areas subject to, or potentially subject to, regulation by the SmartCode.

Residential: characterizing premises available for long-term human dwelling.

Retail: characterizing premises available for the sale of merchandise and food service. See Table 10 and Table 12.

Retail Frontage: Frontage designated on a Regulating Plan that requires or recommends the provision of a Shopfront, encouraging the ground level to be available for Retail use. See **Special Requirements.**

Road (RD): a local, rural and suburban Thoroughfare of low-to-moderate vehicular speed and capacity. This type is allocated to the more rural Transect Zones (T1-T3). See *Table 3A*.

SC58

Rowhouse: a single-family dwelling that shares a party wall with another of the same type and occupies the full Frontage Line. See **Rearyard Building.** (Syn: **Townhouse)**

Rural Boundary Line: the extent of potential urban growth as determined by existing geographical determinants. The Rural Boundary Line is permanent.

Sector: a neutral term for a geographic area. In the SmartCode there are six specific Sectors for regional planning that establish the legal boundaries for Open Space and development.

Secondary Frontage: on corner Lots, the Private Frontage that is not the Principal Frontage. As it affects the public realm, its First Layer is regulated. See *Table 17*.

Setback: the area of a Lot measured from the Lot line to a building Facade or Elevation that is maintained clear of permanent structures, with the exception of Encroachments listed in *Section 5.7*. See *Table 14g.* (Var: build-to-line.)

Shared Parking Factor: an accounting for parking spaces that are available to more than one Function. See *Table 11*.

Shopfront: a Private Frontage conventional for Retail use, with substantial glazing and an awning, wherein the Facade is aligned close to the Frontage Line with the building entrance at Sidewalk grade. See *Table 7*.

Sidewalk: the paved section of the Public Frontage dedicated exclusively to pedestrian activity.

Sideyard Building: a building that occupies one side of the Lot with a Setback on the other side. This type can be a Single or Twin depending on whether it abuts the neighboring house. See Table 9.

Slip Road: an outer vehicular lane or lanes of a Thoroughfare, designed for slow speeds while inner lanes carry higher speed traffic, and separated from them by a planted median. (Syn: access lane, service lane)

Specialized Building: a building that is not subject to Residential, Commercial, or Lodging classification. *See Table 9.*

Special District (SD): an area that, by its intrinsic Function, Disposition, or Configuration, cannot or should not conform to one or more of the normative Community Unit types or Transect Zones specified by the SmartCode. Special Districts may be mapped and regulated at the regional scale or the community scale.

Special Flood Hazard Area: a designation by the Federal Emergency Management Agency (FEMA) that may include the V (Velocity) Zones and Coastal A Zones where building construction is forbidden, restricted, or contingent upon raising to the Base Flood Elevation.

Special Requirements: provisions of Section 3.9, Section 4.7, and Section 5.3 of this Code and/or the associated designations on a Regulating Plan or other map for those provisions.

Square: a Civic Space type designed for unstructured recreation and Civic purposes, spatially defined by building Frontages and consisting of Paths, lawns and trees, formally disposed. See *Table 13*.

Standard Pedestrian Shed: a Pedestrian Shed that is an average 1/4 mile radius or 1320 feet, about the distance of a five-minute walk at a leisurely pace. See Pedestrian Shed.

Stepback: a building Setback of a specified distance that occurs at a prescribed number of Stories above the ground. See Table 8.

Stoop: a Private Frontage wherein the Facade is aligned close to the Frontage Line with the first Story elevated from the Sidewalk for privacy, with an exterior stair and landing at the entrance. *See Table 7*.

Story: a habitable level within a building, excluding an Attic or raised basement. See *Table 8*.

Street (ST): a local urban Thoroughfare of low speed and capacity. See Table 3B and Table 4B.

Streetscreen: a freestanding wall built along the Frontage Line, or coplanar with the Facade. It may mask a parking lot from the Thoroughfare, provide privacy to a side yard, and/or strengthen the spatial definition of the public realm. (Syn: streetwall.) See Section 5.7.5f.

Substantial Modification: alteration to a building that is valued at more than 50% of the replacement cost of the entire building, if new.

Swale: a low or slightly depressed natural area for drainage.

T-zone: Transect Zone.

TDR: Transfer of Development Rights, a method of relocating existing zoning rights from areas to be preserved as Open Space to areas to be more densely urbanized.

TDR Receiving Area: an area intended for development that may be made more dense by the purchase of development rights from TDR Sending Areas.

TDR Sending Area: an area previously zoned for development within a designated Reserved Open Sector (O-2), from which development rights may be transferred to a Growth Sector.

Terminated Vista: a location at the axial conclusion of a Thoroughfare. A building located at a Terminated Vista designated on a Regulating Plan is required or recommended to be designed in response to the axis.

Thoroughfare: a way for use by vehicular and pedestrian traffic and to provide access to Lots and Open Spaces, consisting of Vehicular Lanes and the Public Frontage. See Table 3A, Table 3B and Table 17a.

TND: Traditional Neighborhood Development, a Community Unit type structured by a Standard Pedestrian Shed oriented toward a Common Destination consisting of a Mixed Use center or Corridor, and in the form of a medium-sized settlement near a transportation route. See Table 2 and Table 14a. (Syn: village. Variant: Infill **TND**, neighborhood.)

TOD: Transit Oriented Development. TOD is created by an overlay on all or part of a TND or RCD, or by designation on a Regional Plan, permitting increased Density to support rail or Bus Rapid Transit (BRT) as set forth in *Section 5.9.2d*.

Townhouse: See Rearyard Building. (Syn: Rowhouse)

Transect: a cross-section of the environment showing a range of different habitats. The rural-urban Transect of the human environment used in the SmartCode template is divided into six Transect Zones. These zones describe the physical form and character of a place, according to the Density and intensity of its land use and Urbanism.

SC60

Transect Zone (T-zone): One of several areas on a Zoning Map regulated by the SmartCode. Transect Zones are administratively similar to the land use zones in conventional codes, except that in addition to the usual building use, Density, height, and Setback requirements, other elements of the intended habitat are integrated, including those of the private Lot and building and Public Frontage. *See Table 1*.

Turning Radius: the curved edge of a Thoroughfare at an intersection, measured at the inside edge of the vehicular tracking. The smaller the Turning Radius, the smaller the pedestrian crossing distance and the more slowly the vehicle is forced to make the turn. See Table 3B and Table 17.

Urban Boundary Line: the extent of potential urban growth as determined by the projected demographic needs of a region. The Urban Boundary Line may be adjusted from time to time.

Urbanism: collective term for the condition of a compact, Mixed Use settlement, including the physical form of its development and its environmental, functional, economic, and sociocultural aspects.

Urbanized: generally, developed. Specific to the SmartCode, developed at T-3 (Sub-Urban) Density or higher.

Variance: a ruling that would permit a practice that is not consistent with either a specific provision or the Intent of this Code (Section 1.3). Variances are usually granted by the Board of Appeals in a public hearing. See Section 1.5.

Warrant: a ruling that would permit a practice that is not consistent with a specific provision of this Code, but that is justified by its Intent (Section 1.3). Warrants are usually granted administratively by the CRC. See Section 1.5.

Work-Live: a Mixed Use unit consisting of a Commercial and Residential Function. It typically has a substantial Commercial component that may accommodate employees and walk-in trade. The unit is intended to function predominantly as work space with incidental Residential accommodations that meet basic habitability requirements. See Live-Work. (Syn: Live-With.)

Yield: characterizing a Thoroughfare that has two-way traffic but only one effective travel lane because of parked cars, necessitating slow movement and driver negotiation. Also, characterizing parking on such a Thoroughfare.

Zoning Map: the official map or maps that are part of the zoning ordinance and delineate the boundaries of individual zones and districts. See **Regulating Plan**.

SMART CODE VERSION 9.2